WHAT ARE EXPRESS LANES?

Express Lanes are specially-designated highway lanes that are toll-free for carpools, vanpools, buses and other eligible vehicles. Express lanes also allow solo drivers to choose to pay tolls to use the lane. Tolls for solo drivers increase as traffic congestion increases and decrease as congestion decreases.

EXPRESS LANES BENEFITS

Express lanes have proven to be a successful tool to manage highway congestion locally and in other parts of the country.

BAY AREA EXPRESS LANES WILL:

- Create a seamless network of HOV lanes to encourage carpools, vanpools and express buses;
- Make the best use of HOV lane capacity;
- Provide reliable travel times for customers;
- Better manage lanes to keep traffic moving; and
- Provide solo drivers the choice to pay a toll to use the HOV lanes.

OPERATING AUTHORITY

The Metropolitan Transportation Commission (MTC) and the Bay Area Toll Authority (BATA) have formed a Joint Powers Authority (JPA) to develop and operate MTC's express lanes. The majority of the JPA's five voting members represent the three counties where its lanes are located: Alameda, Contra Costa and Solano. The JPA will make policy and operational decisions, such as toll rates, project phasing and use of revenue.

PROJECT SCHEDULE



^{*}Includes I-880 median barrier improvements.

PROJECT COST

The total cost for this I-880 project is approximately \$76 million, which includes planning, design, construction, utilities, and toll system integration.

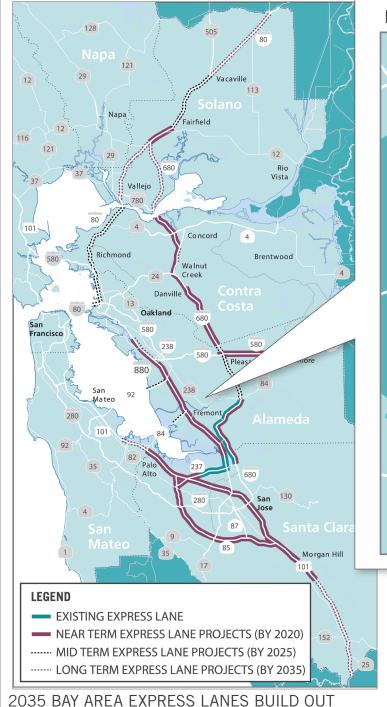


HOW TO REACH US: Visit www.BayAreaExpressLanes.org

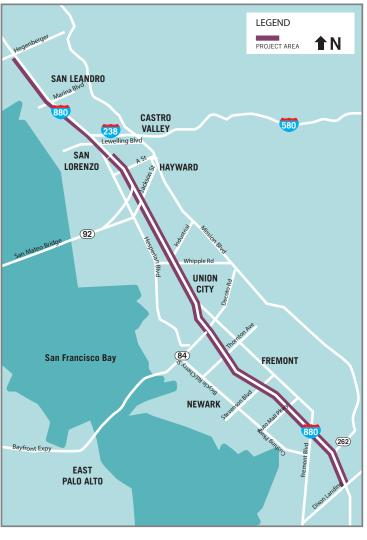


PROPOSED EXPRESS LANE I-880 ALAMEDA HOV LANE CONVERSION

SPRING 2015



I-880 PROJECT DETAIL MAP



I-880 PROJECT PARTNERS









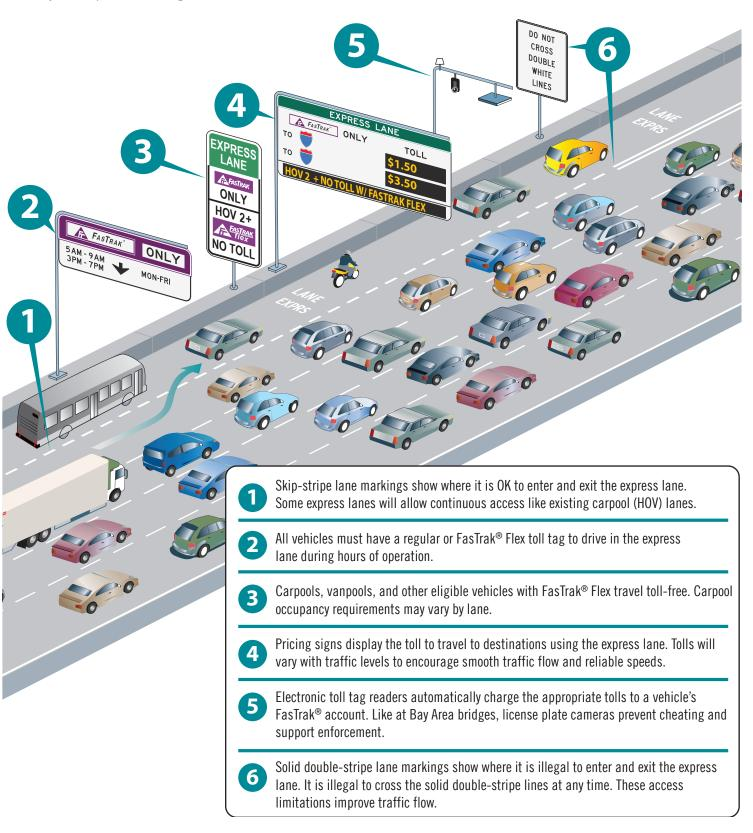


PROJECT DESCRIPTION

The Metropolitan Transportation Commission plans to convert the existing I-880 HOV lanes that run from Marina Blvd. to Dixon Landing Road in the southbound direction and from Dixon Landing Road to Lewelling Blvd. in the northbound direction to an express lane, as well as the future HOV lane that will run southbound from Hegenberger Road to Marina Blvd. The conversion involves lane striping and installing sign gantries, signs, FasTrak® toll tag readers, traffic monitoring video cameras and CHP observation areas. It will result in 51 express lane miles from Oakland to Milpitas.

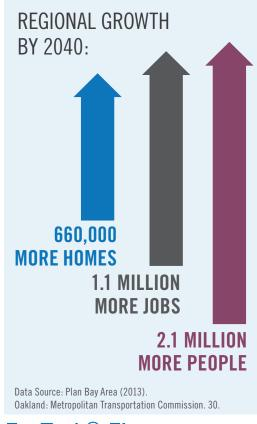
HOW EXPRESS LANES WORK

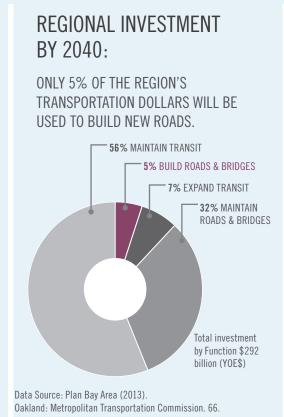
A general description of how express lanes work is below. Depending on the express lane, there could be differences in layout or operations. For lane-specific information, go to www.BayAreaExpressLanes.org.

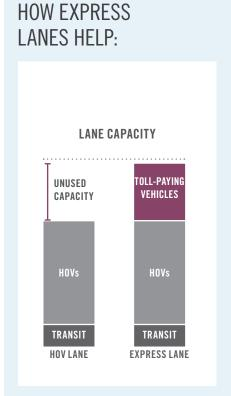


WHY EXPRESS LANES?

While the Bay Area's population is expected to grow, the amount of transportation funding and land for road expansion is limited. Bay Area Express Lanes improve our highways by A) better utilizing capacity, B) improving carpool lane enforcement, C) implementing strategies to improve flow, and D) raising funds to close gaps in the HOV lane network sooner to encourage more carpooling.







FasTrak® Flex

All vehicles will need FasTrak® or FasTrak® Flex to travel in express lanes. Carpools, vanpools and other eligible vehicles will need FasTrak® Flex to travel toll free in express lanes. Before driving, move the switch to show the number of people in the vehicle. Solo drivers can also use regular FasTrak® tags. FasTrak® flex will become available in mid-2015.

