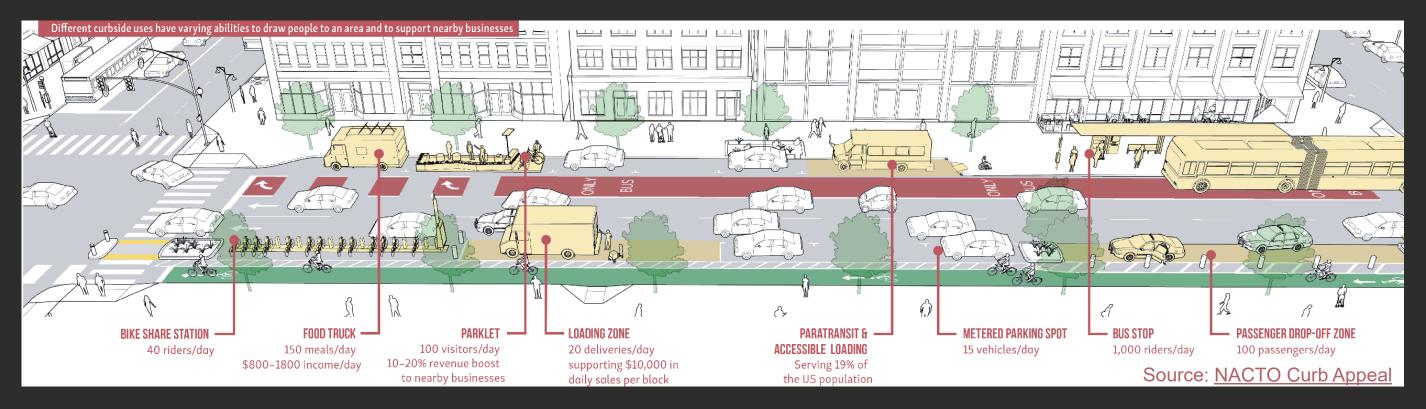

# Managing the Curbside of a Complete Street



Session 3: Complete Streets Management
MTC Tech Transfer Seminar Monday, February 3, 2020

FEHR PEERS | CURBSIDE MANAGEMENT



Steve Davis, PE
Fehr & Peers
San José, CA
s.davis@fehrandpeers.com



Geoff Rubendall, PE
Fehr & Peers
San Francisco, CA
g.rubendall@fehrandpeers.com



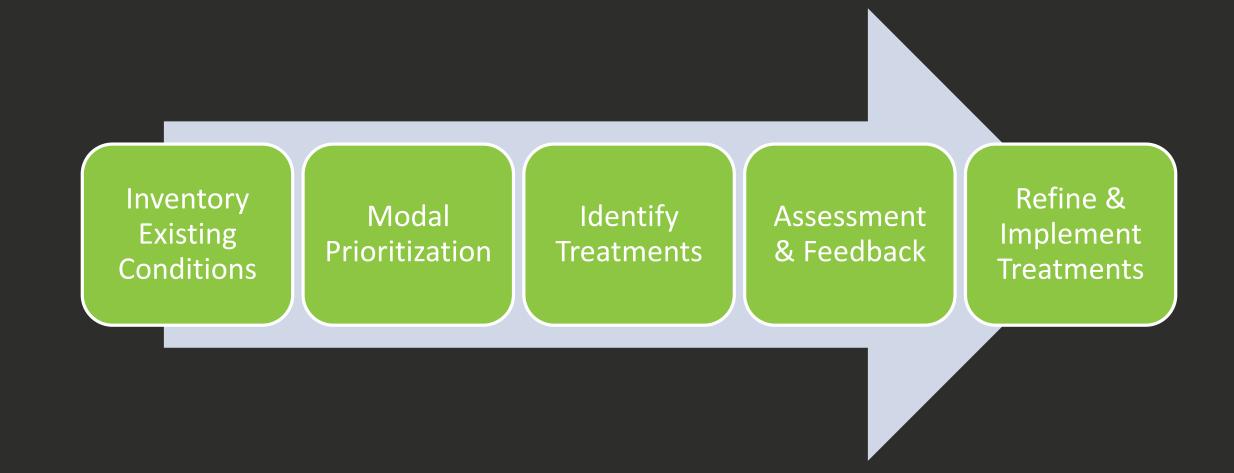
### Introduction to the ITE Guide

- Planning Considerations
- Available Tools and Treatments
- Treatment Selection Process
- Performance Measurement
- Future Considerations
- Additional Resources
- Implemented Strategies and Projects

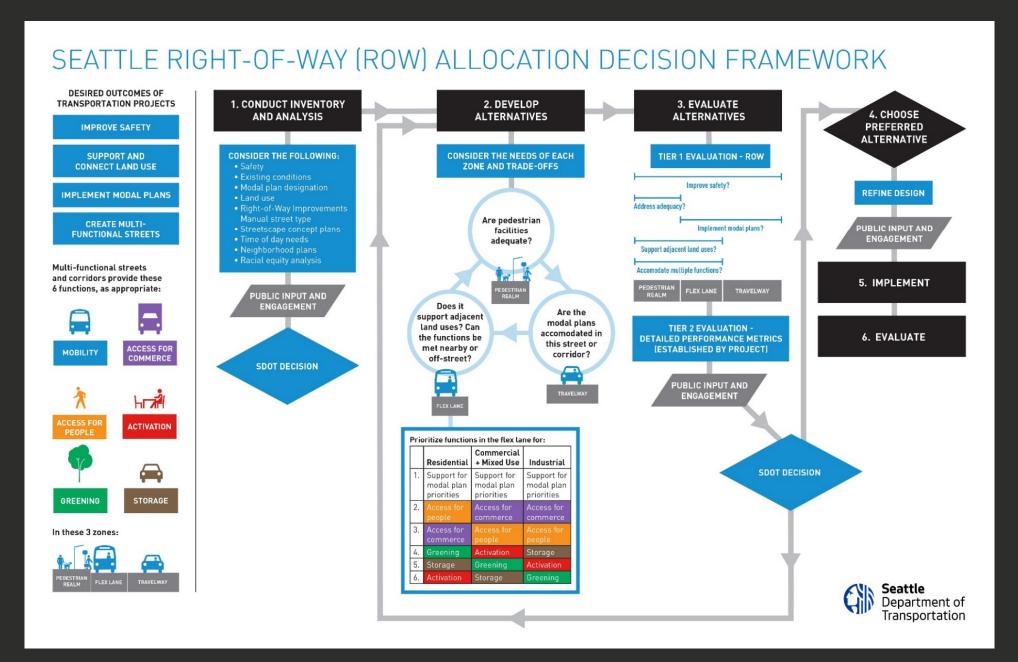
# What is Curbside Management?

| FUNCTION |                        | DEFINITION                                                                               | USES                                                                                                                       |  |
|----------|------------------------|------------------------------------------------------------------------------------------|----------------------------------------------------------------------------------------------------------------------------|--|
|          | MOBILITY               | Moves people and goods                                                                   | Sidewalks Bus or streetcar lanes Bike lanes General purpose travel lanes - includes freight Right- or left-turn only lanes |  |
| *        | ACCESS FOR<br>PEOPLE   | People arrive at their destination, or transfer between different ways of getting around | Bus or rail stops     Bike parking     Curb bulbs     Passenger load zones     Short-term parking     Taxi zones           |  |
|          | ACCESS FOR<br>COMMERCE | Goods and services reach their customers and markets                                     | Commercial vehicle load zone     Truck load zone                                                                           |  |
| HEAR     | ACTIVATION             | Offers vibrant social spaces                                                             | Food trucks     Parklets and streateries     Public art     Seating     Street festivals                                   |  |
|          | GREENING               | Enhances aesthetics and environmental health                                             | Plantings Boulevards Street trees Planter boxes Rain gardens and bio-swales                                                |  |
|          | STORAGE                | Provides storage for vehicles or equipment                                               | Bus layover     Long-term parking     Reserved spaces (e.g. for Police or other government use)     Construction           |  |

## Treatment Selection Process



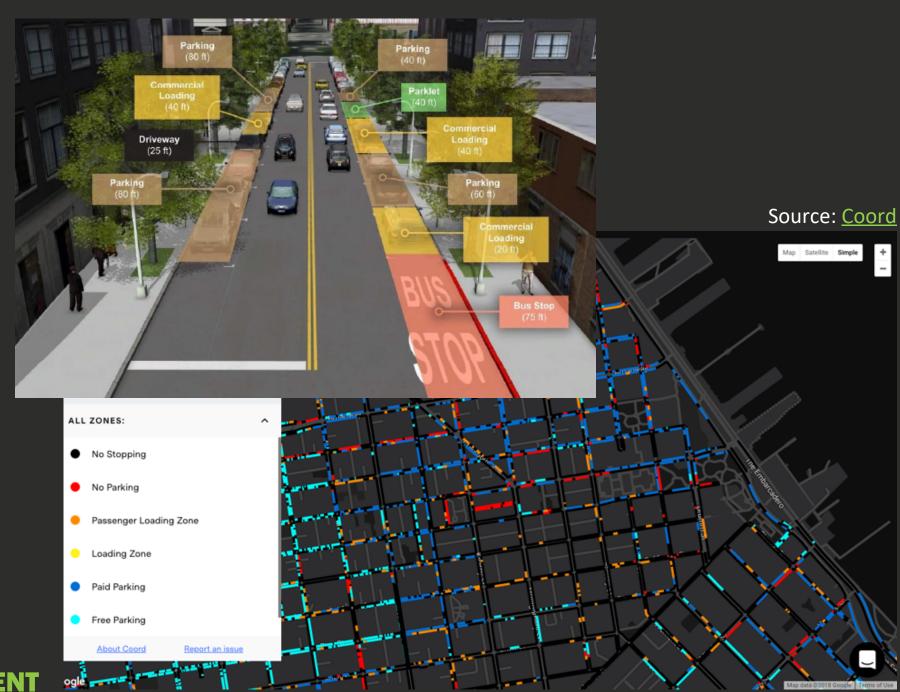
## **Treatment Selection Process**



Source: City of Seattle

# **Inventory** Existing Conditions

- Policies & Codes
- Supply & Utilization
- Needs & Opportunities
- Variety of Data Sources
- More Guidance Coming from FHWA!



## **Modal** Prioritization

#### Sample Priorities


- Transit Priority
- Bicycle Priority
- Pedestrian Priority
- Major Thoroughfare
- Mixed-use Main Street
- Mixed-use Access
- Could Be Others!



## Refine & Implement Treatments

- Flex Zones can serve multiple needs
- > Temporal curb assignments may be most productive
- Quick-build materials allow project refinement







## Data-driven Processes are Repeatable

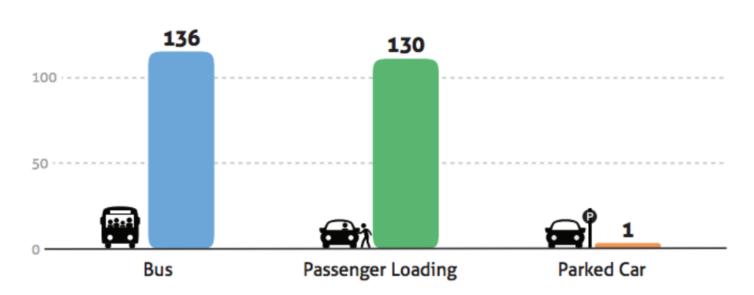
- Establishing goals, MOEs, and appropriate data needs allows effective evaluation of projects
- > Basing decisions on goals and data allows agencies to stand behind decisions
- > Data-driven projects allow more effective identification of lessons learned to improve future projects

| Community identified solutions |                                                                                                                                            | Data collection results                                                                                                                                                                                                                                                                                                                                                                                                                                                                                                                                                                                                                                | Recommendations                                                                                                                                                                                                                                                                                                                                                                                                                                                                                                                                                                                                                                                        | Implementation Action                                   |
|--------------------------------|--------------------------------------------------------------------------------------------------------------------------------------------|--------------------------------------------------------------------------------------------------------------------------------------------------------------------------------------------------------------------------------------------------------------------------------------------------------------------------------------------------------------------------------------------------------------------------------------------------------------------------------------------------------------------------------------------------------------------------------------------------------------------------------------------------------|------------------------------------------------------------------------------------------------------------------------------------------------------------------------------------------------------------------------------------------------------------------------------------------------------------------------------------------------------------------------------------------------------------------------------------------------------------------------------------------------------------------------------------------------------------------------------------------------------------------------------------------------------------------------|---------------------------------------------------------|
|                                |                                                                                                                                            | NA                                                                                                                                                                                                                                                                                                                                                                                                                                                                                                                                                                                                                                                     | Identify opportunities for additional spaces with community walkthrough                                                                                                                                                                                                                                                                                                                                                                                                                                                                                                                                                                                                | Potential administrative actions for curb cut closures) |
| tial                           | <ul> <li>Revisit RPP Program (permit distribution cost, eligibility)</li> <li>Transportation Demand Management Strategies (TDM)</li> </ul> | <ul> <li>Oversaturation of RPP permits:         <ul> <li># of RPP vehicles in N Dupont is 170% more than RPP spaces in N. Dupont</li> <li># of RPP vehicles in Kalorama is only 5% less than the number of RPP spaces in Kalorama</li> <li># of RPP vehicles in S. Dupont is 258% more than the number of RPP spaces</li> </ul> </li> <li>High overnight occupancy in N. Dupont (more than 90%)</li> <li>30% of vehicles in North Dupont/Kalorama are intra-ward plated vehicles</li> <li>Number of Ward 2 RPP vehicles is 5.7 times more than RPP spaces in N. Dupont; 15.5 times more than RPP spaces in Kalorama, and 43 times more than</li> </ul> | <ul> <li>Define a celling for the number of RPP permits than can be obtained per household</li> <li>Demand responsive permit pricing         <ul> <li>Based on the number of permit per household</li> <li>Based on the ratio between the number of registered cars on the block and # of RPP spaces (operational implications)</li> <li>Based on on-site parking availability (equity concerns)</li> </ul> </li> <li>Revisit RPP Zone sizes (smaller RPP zones, or creation of ANC based subzones)         <ul> <li>Residents can only park in their ANCs</li> <li>Residents can pay an additional fee to be able to park in other Ward 2 ANCs</li> </ul> </li> </ul> | Requires legislation  Requires legislation              |
|                                |                                                                                                                                            | <ul> <li>RPP spaces in S. Dupont</li> <li>132 diplomatic vehicles were observed in N Dupont /Kalorama ( a total number of 303 reserved embassy spaces)</li> </ul>                                                                                                                                                                                                                                                                                                                                                                                                                                                                                      | Right size embassy parking                                                                                                                                                                                                                                                                                                                                                                                                                                                                                                                                                                                                                                             | Administrative                                          |
|                                |                                                                                                                                            | NA                                                                                                                                                                                                                                                                                                                                                                                                                                                                                                                                                                                                                                                     | Transportation Demand Management Strategies     Expand carsharing options                                                                                                                                                                                                                                                                                                                                                                                                                                                                                                                                                                                              | Administrative                                          |

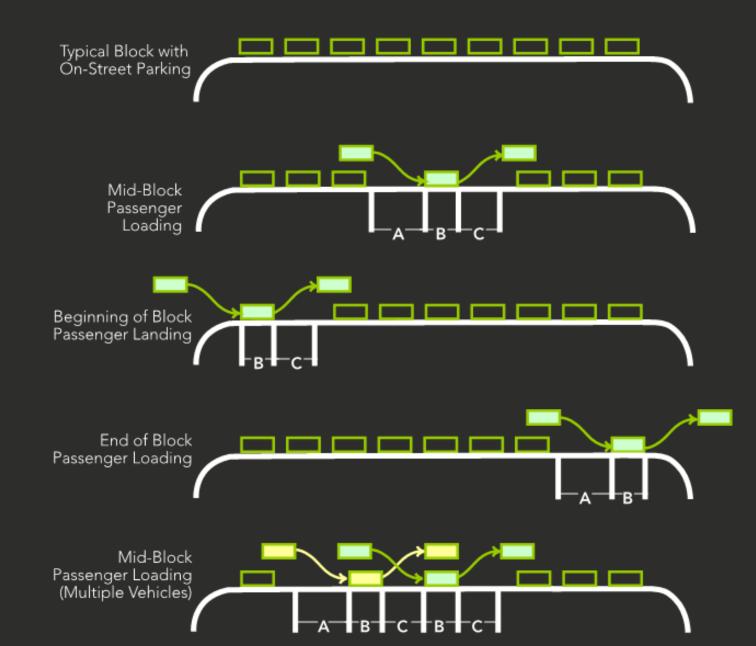
# **Curb Studies** Curb Productivity

Curb Productivity Index = 
$$\frac{Activity}{Time \ x \ Space}$$

#### Curb Space Productivity (Passengers per space-hour)



# **Curb Studies** Space at Curb



- A Entry Length
- B Vehicle Envelope
- C Exit Length

# **Curb Studies** Strategies

#### **Re-allocating Curb Space**



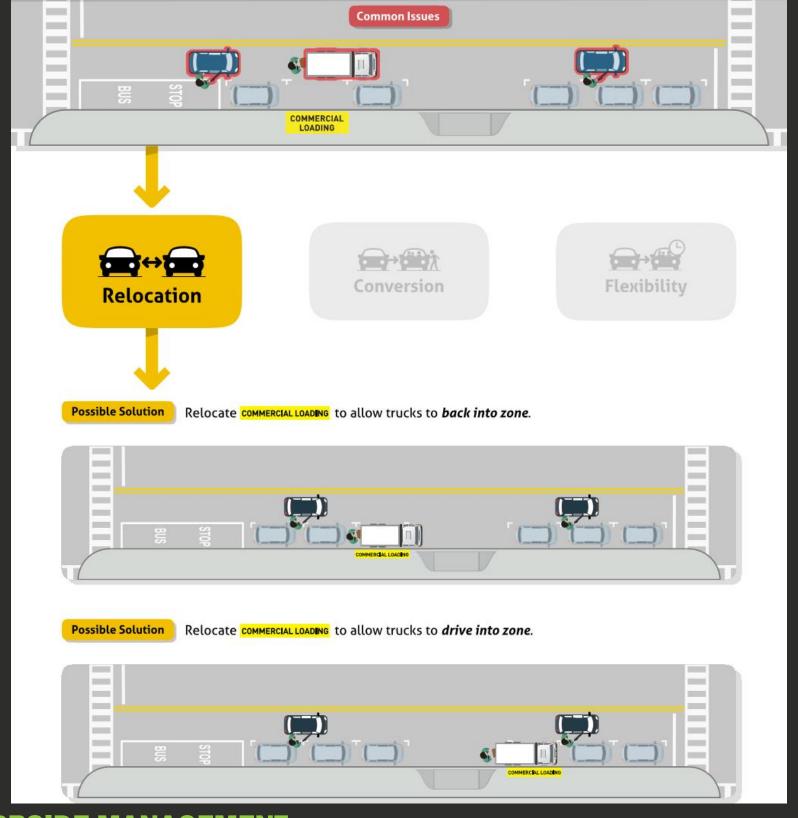
**Relocate** curb spaces to better utilize the curb zone.

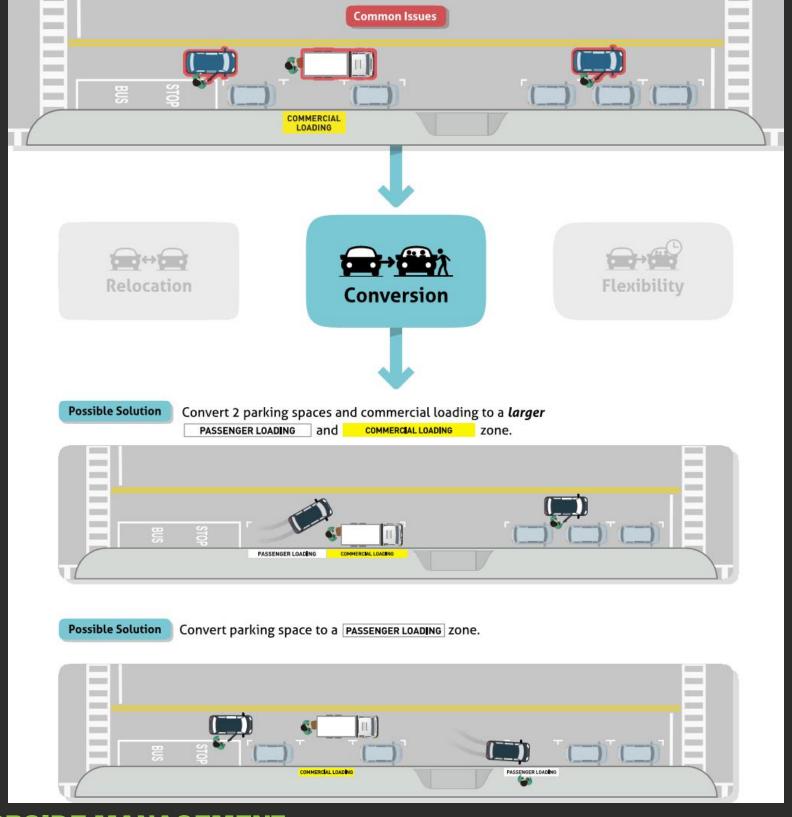


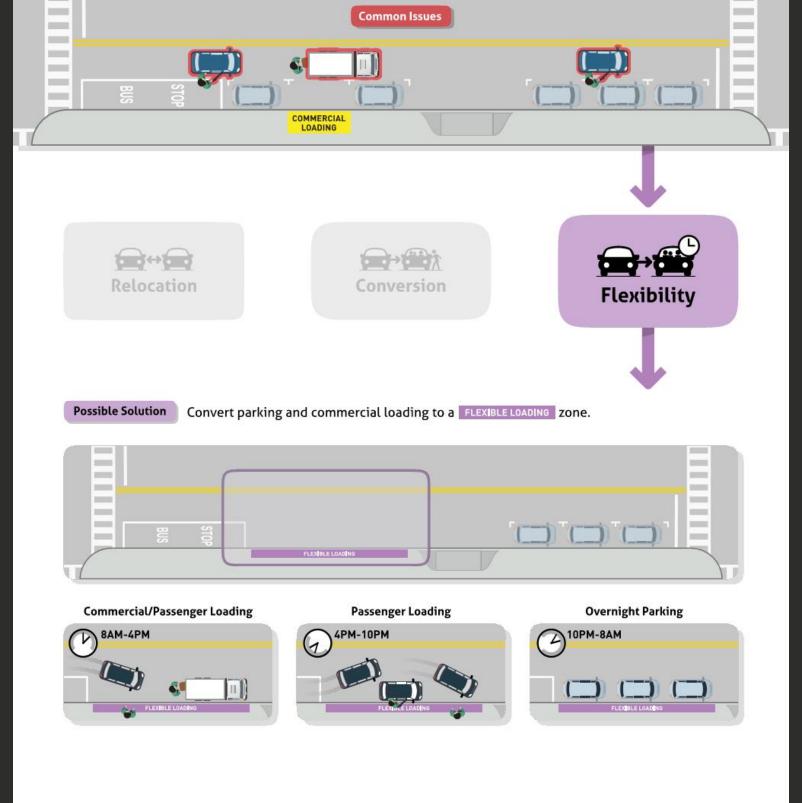
**Convert** curb space to different uses to better utilize the curb zone.



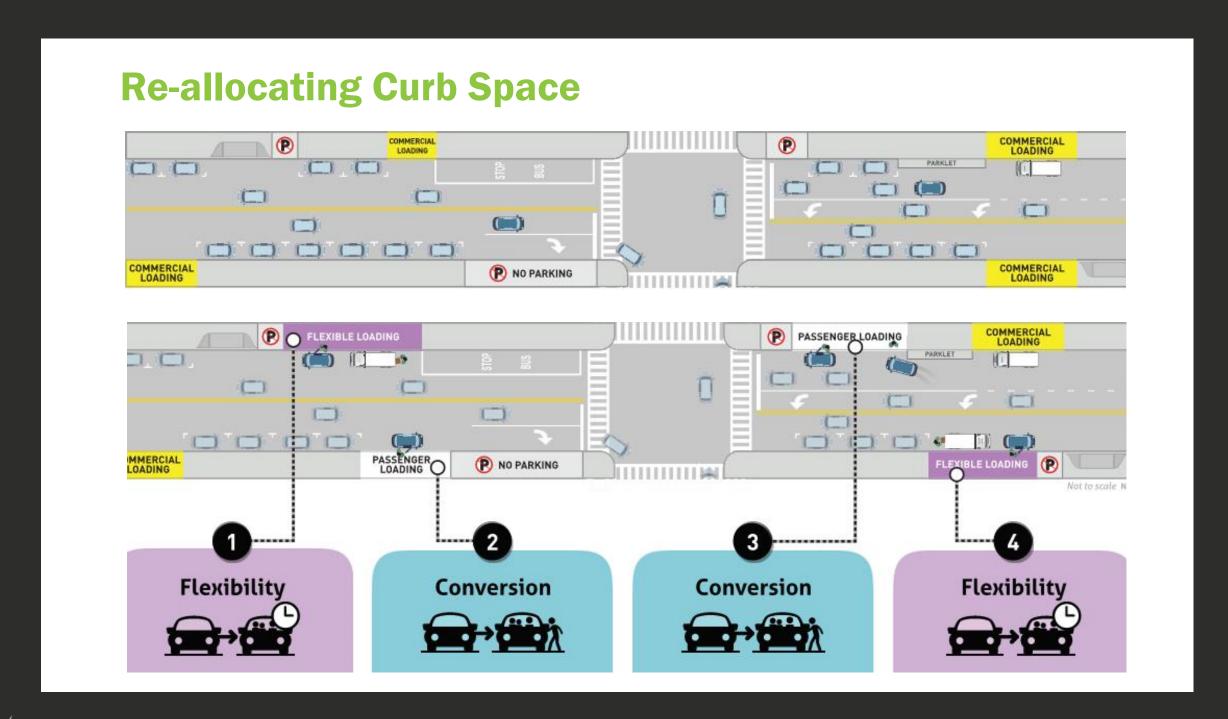
Convert curb spaces to flexible time of day zones to meet demand-based uses throughout the day.










# Curb Studies Recommendations



## Additional Resources








https://www.ite.org/technical-resources/topics/complete-streets/curbside-management-resources/

## Additional Resources






## **Curb Studies** SF & Cincinnati





## **Questions & Discussion**

## Managing the Curbside of a Complete Street



**Steve Davis, PE** 

Fehr & Peers San José, CA

s.davis@fehrandpeers.com



Geoff Rubendall, PE

Fehr & Peers
San Francisco, CA

g.rubendall@fehrandpeers.com