

METROPOLITAN TRANSPORTATION COMMISSION

Joseph P. Bort MetroCenter 101 Eighth Street Oakland, CA 94607-4700 TEL 510.817.5700 TDD/TTY 510.817.5769 FAX 510.817.5848 E-MAIL info@mtc.ca.gov WEB www.mtc.ca.gov

Arterial Operations Committee (AOC)

10:15 A.M. - 12 P.M., Tuesday, January 12, 2016 (10:00 – 10:15 A.M. Networking Time) Conference Room 171 Metropolitan Transportation Commission

101 Eighth Street, Oakland, CA 94607

Chair: Staff Liaison: Linda Lee, MTC

Obaid Khan, City of Dublin Vice Chair: David Huynh, Iteris Jay Stagi, MTC

For more information, please visit the Arterial Operations website at: http://www.mtc.ca.gov/our-work/operate-coordinate/arterial-operations

Meeting Agenda

1. **Introductions (Obaid Khan)**

- a. Meeting Notes from November 10, 2015*
- b. Member Announcements, Reports, or Updates
 - New MTC Website
 - PASS FY15/16 Project Status*

2. **Focused Group Discussion**

- a. AOP Work Plan for 2016 (Linda Lee, MTC)*
- b. AOC Member Engagement Feedback (Obaid Khan)

3. New Technologies for Arterial Operations

- NextGen Arterial Operations Program Project Status (Linda Lee, MTC)* a.
- Connected Vehicle Program Update (Virginia Lingham, MTC)* b.

AOP Task Force (Saravana Suthanthira, ACTC)* 4.

- Summary of AOP Task Force Meetings on November 18 and December 14, 2015
- 5. Adjournment (Obaid Khan)
 - Next Meeting: Tuesday, March 8, 2016 @ 10:15 A.M. at 375 Beale Street, SF

*Attachment included

- This page left blank intentionally -

1. Introductions

Meeting called to order at 10:18 A.M. in Conference Room 171 of the Joseph P. Bort MetroCenter. All members introduced themselves.

a. Meeting notes from the September 8, 2015 meeting were approved without any changes.

b. Linda Lee (MTC) informed the AOC members that the location for the January 2016 meeting is unknown at this time, as it could be at MTC's new office location in San Francisco. The final meeting location will be determined later, based on MTC's move schedule. The address of MTC's new location is 375 Beale Street, San Francisco. It is about a 10- to 15-minute walk from the Montgomery Street BART stations.

Lin Zhang (MTC) provided updates on the PASS FY 15/16 cycle of projects. All eight projects are on schedule. The Draft Existing Conditions Report will be completed for all projects by the end of November.

David Kobayashi (VTA) asked whether MTC will support INRIX data next year. Linda explained that under MTC's new 511 contract, INRIX will no longer be the data source. Instead, Nokia HERE data will be used for the data feed for 511. In order to compare the two data sources, MTC staff will be meeting with representatives from HERE to obtain more information about their data. Staff findings will be presented and discussed at the next AOC meeting. David Huynh (Iteris) and Ganesh Karkee (MTC) mentioned another archived travel time data source, which is the National Performance Management Research Data Set (NPMRDS). In response to MAP-21 requirements, the Federal Highway Administration has acquired NPMRDS data for performance measurement purposes and has made it available for free to state DOTs and MPOs.

2. New Technologies for Arterial Operations

- a. Lin provided an update on the Next Generation Arterial Operations Program (NextGen AOP). Below is a summary of the documents that have been completed by the consultant since September 2015.
 - Final Concept of Operations and Draft System Requirements for the AC Transit project and LAVTA/Dublin projects
 - Draft and Final Verification Plan for the LAVTA/Dublin project
 - Final Verification Plan and Draft Procurement Document for the Fremont project

Lin also mentioned that the City of Fremont issued an RFP on November 5th to procure an adaptive signal control technology for the Fremont project. The proposal due date is December 3rd.

b. Virginia Lingham (MTC) provided updates on Connected Vehicles. Virginia reported that FHWA announced they had selected Connected Vehicle Pilot Deployment sites in New York City, Tampa, FL, and Wyoming. MTC plans on moving forward with deploying Connected Vehicle technology in the region, despite not being selected, and told the group to stay tuned for more information to be announced shortly.

As a follow-up to a question asked at the September AOC meeting regarding Federal Communications Commission (FCC) licensing requirements of roadside Dedicated Short Range Communications (DSRC) equipment, Virginia reported that each agency must hold licenses for the DSRC transmitters they deploy along their roadways. Agencies must first obtain a DSRC geographic area license and then work with FCC to keep the locations of the DSRC transmitters up-to-date. For example, Caltrans would be responsible for licensing equipment along the State Highway Network. More information about the FCC policy regarding DSRC transmitter licensing is available on the FCC website at https://apps.fcc.gov/edocs_public/attachmatch/DA-04-3165A1.pdf.

3. AOP Task Force

As the Chair of the AOP Task Force, Saravana Suthanthira (ACTC) provided updates from the September and October 2015 meetings. At both meetings, the Task Force discussed potential revisions to the PASS Eligibility Requirements. After lengthy discussions, the Task Force agreed to reducing the local cash match requirements for all three tiers. There was also discussion about replacing the jobs/housing requirement with a requirement that better tied to arterial operations. The group agreed to use Average Daily Traffic (ADT) and peak hour traffic as an eligibility requirement, with minimum thresholds set at 20,000 vehicles and 600 per hour per lane, respectively. Linda added that for State-operated signalized intersections, the local cash match requirement will be set at 10% and can be met by either Caltrans and/or the local agency. A question was asked about how recent the traffic data needed to be. Based on feedback from some of the AOC members, 3-year old data seems to be reasonable. Obaid Khan (Dublin) and Rene Baile (Menlo Park) said they collect ADT data every two years, and Massoud Saberian (Santa Rosa) said their agency collects data every year on major roads and every three years on other roads.

At the October Task Force meeting, there was a discussion about the future of the BASIS database, which is a central repository for traffic signals. If the data is not kept up-todate, the database will not serve any purpose. To assess a local agency's willingness to keep the data up-to-date, a survey was sent out by MTC to the 101 local agencies in the Bay Area. As of November 10, only 16 responses had been received. The deadline to complete the survey is November 12. At the request of some AOC members, the deadline will be extended by a week. Saravana and David (VTA) will send a reminder to the local agencies within their county jurisdictions. As a former City of Fremont staff, David (Iteris) said it will be difficult to update annually. These data might come in different formats from each agency, e.g., electronic, hard copy, etc. Linda raised the issue about thresholds, i.e., what is the appropriate minimum agency participation level to justify keeping the database. For example, if 60% of the agencies agree to keep their data up-todate, is this enough to make the database useful? Should there be a threshold, or is it an all-or-none condition? Don Shupp (WP Signal) said there might be objections from local agencies, because they need to do traffic signal data entry. They may not have the resources for that.

4. Featured Presentation

Katherine Mertz (Sensys Networks) made a presentation titled, "Arterial Travel Time Using Wireless Vehicle Detection - Arterial Data Collection." In the presentation, she shared examples of their travel time system that has been deployed at various locations.

5. Other Business

- a. Vice-chair Obaid Khan became the new AOC Chair for 2016.
- b. Saravana nominated David Huynh (Iteris) to be the AOC Vice-chair for 2016. With no objections from the AOC, David accepted the nomination.

6. Adjournment

The meeting adjourned at 12:02 P.M. The next meeting will be held on Tuesday, January 12, 2016. The location of the meeting will be determined at a later date.

Arterial Operations Committee

Attendees from meeting on Tuesday, November 10, 2015

	Name	Agency	Phone No.	E-Mail
1	Allen Chen	St. Francis Elec.	510.695.0582	achen@sfe-inc.com
2	Amanuel Haile	Marin Co	415.499.7137	ahaile@marincounty.org
3	Brian Sowers	Kimley-Horn	925.398.4862	brian.sowers@kimley-horn.com
4	David Huynh	Iteris	510.423.0742	dxh@iteris.com
5	David Kobayashi	VTA	408.321.5892	david.kobayashi@vta.org
6	David Mahama	DKS	510.267.6613	dcm@dksassociates.com
7	Donald Shupp	WP Signal	510.276.6400	shupp@wpsignal.com
8	Dustin Hinds	Trafficware	415.215.7007	dustinhinds@trafficware.com
9	Dylan Grabowski	Caltrans	510.286.6304	dylan.grabowski@dot.ca.gov
10	Ganesh Karkee	MTC	510.817.5625	gkarkee@mtc.ca.gov
11	Katherine Mertz	Sensys	510.326.9796	kmertz@sensysnetworks.com
12	Lin Zhang	MTC	510.817.5616	lzhang@mtc.ca.gov
13	Linda Lee	MTC	510.817.5825	llee@mtc.ca.gov
14	Massoud Saberian	City of Santa Rosa	707.543.3818	msaberian@srcity.org
15	Obaid Khan	Dublin	925.833.6634	obaid.khan@dublin.ca.us
16	Octavio Duran	Menlo Park		oduran@menlopark.org
17	Patrick Armijo	VTA	562.441.1776	Patrick.Armijo@vta.org
18	Randolph Craig	Danville	925.314.3375	rcraig@danville.ca.gov
19	Rene Baile	Menlo Park	650.330.6770	rcbaile@menlopark.org
20	Rich Shinn	Iteris	925.872.0834	RJS@iteris.com
21	Ron Hernandez	Econolite	510.207.2281	rhernandez@econolite.com
22	Saravana Suthanthira	Alameda CTC	510.208.7426	ssuthanthira@alamedactc.org
23	Shirley Chan	Daly City	650.991.8231	schan@dalycity.org
24	Vamsi Tabjulu	ТЈКМ	510.325.3462	vtabjulu@tjkm.com
25	Virginia Lingham	MTC	510.817.5826	vlingham@mtc.ca.gov
26	Wendy Tao	Siemens	415.246.2822	wendy.tao@siemens.com

#	County	Project Sponsor	Project Corridor (# of signals)	# of Signals	GPS Clocks	Project Services and Plans	Consultant	Project Status*
1	Alameda	Fremont	Fremont Blvd (8), Mowry Ave (8), Stevenson Blvd (8)	24	0	Weekday (AM/MD/School/PM) (24); Weekend (One peak period) (24)	Iteris	3A
2	Alameda	Hayward	Tennyson Rd (13)	13	6	Weekday (AM/MD/PM) (13)	Iteris	3A
3	Alameda	Oakland	40th St (8), Harrison St (15), Jackson St (10), MacArthur Blvd (10)	43	40	Weekday (AM/MD/PM) (43); Weekend (two peak periods) (43)	KHA	2B
4	Alameda	San Leandro	San Leandro Blvd (7)	7	1	Weekday (AM/MD/PM) (7); Weekend (three peak periods) (7)	Iteris	3A
5	Napa	Napa	Hwy 121 (12), Redwood Rd/ Trancas St (9), Soscol Ave (5)	26	17	Weekday (AM/MD/PM) (14); Weekend (two peak periods) (14); Data Collection Only (12)	ТЈКМ	1B
6	Contra Costa	Oakley	Main St (5)	5	5	Weekday (AM/MD/PM) (5); Weekday (Two school Peaks) (5)	TJKM	2B
7	Santa Clara	Sunnyvale	Java Dr (5), Mathilda Ave/ Sunnyvale Saratoga Rd (24), Maude Ave (4), Tasman Dr (4)	37	0	Weekday (AM/MD/PM) (37); Weekend (two peak periods) (17)	DKS	2A
8	San Mateo	South SF	Hickey Blvd (5), Gateway Blvd (5)	10	8	Weekday (AM/MD/PM) (10); Weekend (two peak periods) (10); Weekday (One school Peak) (5)	ТЈКМ	2A
			Total	165	77			

Program for Arterial System Synchronization (PASS) FY 15/16 Cycle - Project Status Update (As of 12/30/2015)

* 1B = Final Scope, Schedule and Budget; 2A = Draft Existing Conditions Report; 2B = Final Existing Conditions Report; 3A = Draft Recommendations Report. (#) Indicates the number of signals.



METROPOLITAN TRANSPORTATION COMMISSION Joseph P. Bort MetroCenter 101 Eighth Street Oakland, CA 94607-4700 TEL 510.817.5700 TDD/ITY 510.817.5769 FAX 510.817.5848 E-MAIL info@mtc.ca.gov WEB www.mtc.ca.gov

DATE: January 5, 2016

Memorandum

TO: Arterial Operations Committee (AOC)

FR: Linda Lee, MTC

RE: Work Plan for 2016

The goals of MTC's Arterial Operations Program are:

- ✓ Goal 1 (Regional/Multi-jurisdictional): Promote regional benefits, support institutional coordination, and ensure consistency and operational efficiency along major corridors crossing multiple jurisdictions
- ✓ Goal 2 (Technical Assistance Program): Support local agencies in their efforts to improve multimodal mobility and safety along major corridors
- ✓ Goal 3 (Arterial Operations Committee): Provide a forum for sharing information, discussing and developing solutions to shared issues, and guiding the overall Program
- ✓ Goal 4 (Technology): Encourage integration of advanced technologies (e.g., connected vehicle and ITS-related equipment and infrastructure) aimed at improving arterial management and operations for all modes
- ✓ Goal 5 (Funding): Advocate for additional resources to support the goals of the Program

Table 1 presents a Work Plan of major work activities anticipated to be performed in 2016 to help achieve the Program goals.

Table 1: Anticipated AOP Work Plan for 2016

Approx. Timeline	NextGen AOP FY14/15	PASS FY15/16	PASS FY16/17	Seminar/ Workshop	Featured Presentation (possible topics*)
January	Fremont and County of Santa Clara Projects: Consultant Procurement for Project Evaluation				• TranSync (an innovative signal timing software)
March	Fremont and County of Santa Clara Projects: March MTC Operations Committee Approval, if needed		Call for Projects		• MTC's Value Pricing Pilot (VPP) Project
May	Evaluation Plan Development <u>Fremont and County of Santa Clara Projects</u> : "Before" Data Collection (Apr-May)	Project Implementation	June MTC Operations Committee Approval of Projects	NHI Signal Course	 • VTA Connected Vehicle Projects • INRIX Arterial Data Demonstration • Transit Queue Jump Lanes
July	LAVTA Project: Consultant Procurement for Project Evaluation	Draft Project Factsheets	Kick-off Meetings (Jul-Aug)		• Vehicle-to-Infrastructure (V2I)
September	LAVTA Project: Sept MTC Operations Committee Approval, if needed Evaluation Plan Development	Final Project Factsheets		NHI Signal Course?	 Guidance Documents and Tools (for Connected Vehicle Deployments) Regional ITS Architecture Update
November	LAVTA Project: "Before" Data Collection (Oct-Nov)			Tech Transfer Seminar (Oct) (Topic: TBD)	 Shared Mobility: Potential Impacts on Local Congestion AC Transit BRT Line 51

Note: *Featured presentation topics are subject to change, if other ideas are requested.

			NextGen A	OP Projects	
#	Key Deliverable	AC Transit	LAVTA/ Dublin	City of Fremont	County of Santa Clara
1	1a. Draft SEMP	Completed	Completed	Completed	n/a
1	1b. Final SEMP	Completed	Completed	Completed	n/a
2	2a. Draft User Needs Report	Completed	Completed	Completed	Completed
2	2b. Final User Needs Report	Completed	Completed	Completed	Completed
2	3a. Draft ConOps	Completed	Completed	Completed	n/a
3	3b. Final ConOps	Completed	Completed	Completed	n/a
4	4a. Draft System Requirements	Completed	Completed	Completed	Completed
4	4b. Final System Requirements	Completed**	Completed	Completed	Completed
~	5a. Draft Verification Plan	Completed**	Completed	Completed	Completed
5	5b. Final Verification Plan	Ongoing*	Completed**	Completed	Completed
ć	6a. Draft Procurement Document	*	Ongoing*	Completed	n/a
6	6b. Final Procurement Document	*	*	Completed **	n/a
7	7. Vendor Selection	*	*	Ongoing*	n/a
8	8. System Deployment	*	*	*	Ongoing*
9	9. System Acceptance	*	*	*	*
10	10. Project Evaluation	*	*	*	*

NextGen Arterial Operations Program Project Status

Note: * Deliverables to be completed later. ** Deliverables completed in the last two months (between the last and current AOC meetings)

January 5, 2015



METROPOLITAN TRANSPORTATION COMMISSION

Joseph P. Bort MetroCenter 101 Eighth Street Oakland, CA 94607-4700 TEL 510.817.5700 TDD/I^{*}I^{*}Y 510.817.5769 FAX 510.817.5848 E-MAIL info@mtc.ca.gov WEB www.mtc.ca.gov

DATE:

Memorandum

TO: Arterial Operations Committee (AOC)

FR: Virginia Lingham, MTC

RE: Connected Vehicle Program Update

USDOT Releases CV Basics Toolbox and CV 101 Course

US Department of Transportation (USDOT) has released a new set of tools to help practitioners, as well as the public, understand the concepts and the promise of connected vehicle technologies. USDOT hopes that through this new site, everyone can understand the fundamentals of connected vehicles and learn why everyone at USDOT is so excited about this promising technology. The CV Basics Toolbox can be accessed at http://www.its.dot.gov/cv_basics/

Additionally, USDOT has teamed with the Consortium for ITS Training and Education (CITE) to make their Connected Vehicles 101 course available online for no charge. This is an introductory course that is aimed towards transportation planners, managers, and engineers at state and local agency levels, who are interested in learning more about the Connected Vehicle Program and its benefits and implications for public agencies. Additional courses covering more advanced connected vehicle topics are expected to be available in 2016. More information about the CV101 Course is available at http://www.citeconsortium.org/.

Vehicle to Infrastructure (V2I) Deployment Coalition

In early 2015, American Association of State Highway and Transportation Officials (AASHTO), Intelligent Transportation Society of America (ITSA), and Institute of Transportation Engineers (ITE) teamed together to coordinate each organization's efforts and bring together the knowledge base of their membership in order to help accelerate consistent and effective deployments of Connected Vehicle technologies.

The V2I Deployment Coalition (V2I DC) has been slated to complete its activities within an 18-month schedule that will end July 2016; however, discussions and planning are underway to extend the V2I DC beyond the initial 18 months. The V2I DC activities are arranged around five technical working groups focused on specific topic areas: Deployment Initiatives; Deployment Research; Infrastructure Operator, OEM, and Supplier Partnerships; Deployment Guidance; and, Deployment Standards. More information is available at http://www.transportationops.org/V2I/V2I-overview.

SF Bay Area Regional Architecture Update

MTC currently has efforts underway to complete a comprehensive update to the SF Bay Area Regional ITS Architecture by summer 2016. Many local agency members of the AOC are listed as stakeholders that will be contacted by MTC's consultant over the next few months as part of the update. When contacted, it is important that local agencies mention their interest and plans for connected vehicle technologies in order to plan for proper integration and interoperability.



METROPOLITAN TRANSPORTATION COMMISSION Joseph P. Bort MetroCenter 101 Eighth Street Oakland, CA 94607-4700 TEL 510.817.5700 TDD/TTY 510.817.5769 FAX 510.817.5848 E-MAIL info@mtc.ca.gov

Memorandum

- TO: Arterial Operations Committee (AOC)
- FR: Linda Lee, MTC
- CC: AOP Task Force

RE: AOP Task Force - November 18, 2015 Meeting Summary

The AOP Task Force held a meeting on November 18, 2015. This memo provides a summary of the key discussion items:

- Final revisions to the PASS eligibility requirements were discussed -
 - At the October meeting, the Task Force agreed to do more research before deciding on reasonable ADT and peak hour volume thresholds for project eligibility. That research has been conducted, and several members of the group presented data that had been collected within the last three years along major arterials in the Bay Area. Based on the findings (see attached), a majority of these arterials exceeded the proposed ADT threshold of 20,000 vehicles and proposed peak hour volume threshold of 600 vehicles per hour per lane. Therefore, the group agreed to set the final thresholds at these levels for project eligibility purposes (see attached).
- The future of BASIS (Bay Area Signalized Intersection System) was discussed -
 - At the October meeting, the group agreed to conduct an online survey among the local jurisdictions in the Bay Area to determine who currently has a database or other electronic tracking tool for signal inventory purposes, as well as to assess their willingness to keep the data in the regional database updated, should BASIS be retained.
 - The survey results were presented at the meeting (see attached). The survey was sent to all 101 local agencies on November 4, 2015. A total of 35 agencies (32%) responded to the survey. Highlights of the results are as follows:
 - ✓ About 80% of the respondents have some type of electronic tracking tool they use for signal inventory purposes mostly in the form of an Excel file.
 - ✓ About 80% said they would be willing to make periodic updates to keep their data up-todate, with most of them willing to update the data only annually.

DATE: January 5, 2016

- ✓ About 57% said the primary reason they would access the database would be to perform queries on signalized intersections within their jurisdiction, followed by 49% who would use it to generate reports.
- ✓ About 57% sees value in having a regional database, but another 31% are not sure.
- The group felt the survey results did not indicate an overwhelming need for a regional database. If most of the agencies were to use it to run queries on the signals within their own jurisdiction, a regional database is not needed to perform this function. If the database is to be used for cross-jurisdictional purposes, an agency would most likely call the other agency to get accurate signal information. Also, they may not be able to rely on the data in the database, as it may be outdated (i.e., most agencies would update the data only annually). In view of this, several suggestions/observations were made:
 - It was suggested that perhaps the database should just contain information such as, signal ownership, location, and contact information, rather than the current data attributes.
 - It was also suggested that, if the database were retained with its current attributes, perhaps only the signals along major arterials would be included, rather than all 10,000 signals in the Bay Area.
 - Some members suggested the current database be left as is, with no new updates, since there is no harm in keeping it. If, or when, there is a purpose, it can be revisited at that time.
- Before a final decision is made about the database, a Task Force member offered to seek feedback from the CMAs regarding the use of a regional signal database for countywide and corridor planning purposes.
- Research on funding opportunities was discussed
 - Due to limited funding for the immediate future years of the arterial program (about \$3 million/year of STP/CMAQ funds), other possible fund sources are needed to supplement the STP/CMAQ funds. To that end, MTC staff have been researching funding opportunities that could be available to fund arterial improvement projects. The results of this research are summarized in the attached matrix.
 - These other funds are external sources in addition to the MTC's \$3 million/year of PASS funding, and therefore expands the funding opportunities available for local jurisdictions to implement operational improvements. The funding opportunities identified in the matrix are grant programs (similar to PASS) and have specific project eligibility requirements. Depending on the eligibility requirements, MTC, CMAs, and/or local agencies can collaboratively or individually apply for these funds for a specific improvement project they would like to implement. By doing so, this could potentially free-up some of the PASS funds

that would have gone to these other improvement projects, thus making more PASS funds available for projects that only qualify for PASS (i.e., time-of-day coordination projects).

- The primary purpose for the research is to help local agencies, as well as MTC, identify all available funding opportunities that could be used to implement different types of arterial improvement projects such as, adaptive signal control, TSP, connected vehicles, etc. If agencies decide to pursue some of these grants, MTC could provide assistance or even be a joint applicant, depending on the project and who can apply.
- Some suggested revisions to the list of grant opportunities include: 1) Add contact and funding cycle information; 2) Add information about who can apply for the funds; and 3) Under "Type of Funding", break down "local" into either "regional" or "county".
- A member of the Task Force made a suggestion to invite a representative from some of these funding agencies to an upcoming AOC meeting. They could provide more information about their grant program and talk about the types of projects that are eligible for funding.
- The next AOP Task Force meeting is December 14, 2015. The group agreed to extend the monthly meetings through February 2016 to complete the identified tasks.

Agency	Corridor	Count Location	Weekday ADT	Weekend ADT	I	Peak Hour Volume (Directional)		Date	
					AM	PM	# of Lanes	Max Per Lane	
		Btwn Oak Grove Road and Via Monte	38932	28308	2101	2337	3	779	11/1/2014
	Ygnacio Valley Road	Btwn Bancroft Road and San Carlos Drive	58453	41374	2776	2839	3	946	11/1/2014
Walnut Creek		Btwn Civic Drive and Broadway	44153	31550	1933	1706	3	644	11/1/2014
	Traat Baulovard	Btwn Oak Road and Jones Road	46751	35770	2167	1820	4	542	11/1/2014
	Treat Boulevard	Btwn Bancroft Road and Candelero Drive	49191	35147	2763	2359	3	921	11/1/2014
		Btwn Hayman Street and Central Avenue	23994	17063	1063	974	2	532	10/10/2014
	Whipple Road	Btwn Ahern Avenue and Dyer Street	25173	14467	1112	1168	2	584	10/10/2014
Union City and		Btwn Industrial Parkway and Wiegman Road	32952	21513	1303	1100	3	434	10/10/2014
Hayward		Btwn Walmart Entrance and Whipple Road	33051	34752	885	1427	2	714	10/10/2014
	Dyer Street	Btwn Ratekin Drive and Extended Stay America Entrance	23505	23309	842	1027	2	514	10/10/2014
		Btwn Fremont Boulevard and Osgood Road	46230	33303	2108	2263	2	1132	1/30/2015
Fremont	Auto Mall Parkway	Btwn Grimmer Boulevard and Southlake Commons	42207	34250	1673	1730	2	865	1/30/2015
		Btwn Sycamore Drive and 18th Street	21635	17402	736	896	3	299	10/2/2015
Antioch	Auto Center Drive	Btwn SR-4 Westbound Ramps and Century Boulevard	35014	29731	1164	1417	3	472	10/2/2015
	Somersville Road	Btwn Fairview Drive and Mall / Somersville Towne Center	15000	14023	461	594	2	297	10/2/2015
	Somersvine Road	Btwn Middlefield Road and Cowper Street	38542	25478	1562	1593	2	797	11/1/2013
Santa Clara County	Oregon Expressway	Btwn Louis Road and Ross Road	35188	24914	1531	1375	2	766	11/2/2013
	Red Hill Avenue	west of Ancho Vista Avenue	40735	34610	1829	1879	2	940	11/18/2013
	Central Boulevard	west of Redwood Road	10728	9010	526	568	1	568	11/18/2013
San Anselmo	Central Boulevaru	Btwn Mariposa Avenue and Bell Avenue	19365	15734	940	992	2	496	11/18/2013
Sall Anseimo	Sir Francis Drake Boulevard	•					2		
		Btwn San Francisco Boulevard and Calumet Avenue	34826	28385	1813	1700	2	907	11/18/2013
		Btwn San Anselmo Avenue and Broadmoor Avenue	28244	25419	1358	1348		679	11/18/2013
	Tassajara Road Hacienda Drive	Btwn I-580 WB Ramps and Koll Center Drive	37345	35567	1377	1629	3	543	10/3/2013
Dublin		Btwn Central Parkway and Gleason Drive	18704	16303	1216	1009	2	608	10/3/2013
		Btwn I-580 WB Ramps and Martinelli Way	30875	29074	882	1667	3	556	10/3/2013
		Btwn Dublin Boulevard and Haven Place	10871	5688	518	643	2.5	257	10/3/2013
	Hamilton Avenue	Btwn 3rd Street and Central Avenue	48751	41495	1819	2036	3	679	10/12/2013
Campbell and San		Btwn Dover Avenue and Manchester Avenue	35048	25045	2095	2157	3	719	10/12/2013
Jose	Meridian Avenue	Btwn Blackford Lane and Alta Glen Drive	30283	21815	1547	1645	2	823	10/12/2013
		Btwn Lenn Avenue and Hamilton Avenue	29653	20463	1844	1684	2	922	10/12/2013
		Btwn Medallion Drive and Hop Ranch Road	37730	28037	1406	1588	2	794	10/2/2012
Union City	Alvarado Niles Road	Btwn Meyers Drive and Decoto Road	25135	21135	975	1100	2	550	10/2/2012
		Btwn Western Avenue and Central Avenue	33953	25472	1663	1545	2	832	10/2/2012
	Keyes Street	Btwn 10th Street and 11th Street	22547	18903	867	1435	2.5	574	2/11/2014
	3rd Street	Btwn San Carlos Street and San Salvador Street	10491	76878	1294	627	2	647	2/5/2014
	4th Street	Btwn San Carlos Street and San Salvador Street	14539	10380	679	1502	2	751	2/5/2014
	Almaden Boulevard	Btwn Convention Center and Woz Way	13621	7983	1214	1241	2	621	2/11/2014
	11th Street	Btwn San Carlos Street and San Salvador Street	17093	11622	1621	1170	2	811	2/5/2014
	10th Street	Btwn San Carlos Street and San Salvador Street	18068	10350	838	1768	2	884	2/11/2014
	Lindding Ctroot	Btwn Pedro Street and Guadalupe Parkway	13323	5828	622	770	1.5	513	2/11/2014
	Hedding Street	Btwn Sakura Drive and 9th Street	12295	7565	653	717	1	717	2/11/2014
	01 D I	Btwn Leeward Drive and Galahad Avenue	25664	25167	792	1457	3	486	2/11/2014
San Jose	Story Road	Btwn Capitol Expressway and McGinness Avenue	40704	40362	1363	1658	3	553	2/11/2014
		Btwn Branham Lane and Valleyhaven Way	29587	23469	2086	1652	3	695	2/11/2014
	Monterey Road	Btwn Branham Lane and Valleyhaven Way	37805	29199	2732	2423	3	911	2/11/2014
	,	Btwn Curtner Avenue and Tully Road	34112	24728	2532	1950	3	844	2/11/2014
	Oakland Road	Btwn Commercial Street and US-101 NB	38475	28325	1238	1535	2	768	2/11/2014
	Santa Teresa Blvd.	Btwn Kiowa Circle and Heathercreek Way	18555	15548	897	859	3	299	2/11/2014
	Saratoga Avenue	Btwn Colombo Drive and Payne Avenue	30086	29853	1020	1280	2	640	2/11/2014
	Campbell Avenue	Bitwin Colombo Drive and Faylic Avenue Bitwin Saratoga Avenue and El Paseo de Saratoga	27029	25104	1161	1200	2	702	2/11/2014
	Sampoon Avenue	Btwn Snell Avenue and Entrada Cedros	44620	41435	1501	1864	3	621	2/11/2014
	Blossom Hill Road								
		Btwn Calahan Avenue and Chesboro Avenue	23822	22226	836	1112	3	371	2/11/20

Arterial ADTs from the past PASS projects (FY 2012-13 to 2014-15)

Auto Mall Parkway Fremont Between Grimmer Boulevard and Osgood Road 2 Bonnerville Road Antroch Between Fainview Drive and Mal/Somerville Towne Center 3 Judo Centro Drive Antroch Between Star Star WB Rangs and Esh Street 4 Igracio Valley Road Wainut Creek Between Oka Garo Mana and Star MB Rangs and Star Star Star Star Star Star Star Star		rial ADTs from the past PASS projects (Roadway	Agency	Location	Weekday ADT	Data Collection
2 Struct Price Antioch Between Fairvice Drive and Mall/Somersville Towne Center 4 Struct Valley Road Wainut Creek Between Dak Grow Road and Dak Road 5 Trest Boulevard Wainut Creek Between Dak Grow Road and Dak Road 6 Whipple Road Union City/Hayward Between Dak Road and Backin Drive 8 Sin Bruno Avenue Sam Bruno Between Cestmoor Drive to El Camino Real 9 Sin Struct Suitun City East of Somo Drive 10 Suitun City East of Somo Drive El Camino Real 11 Castro Valley Roulevard Alameda County South of Pintal Drive 11 Castro Valley Roulevard Weat of Castro Valley Roulevard 12 Nothridge Avenue Alameda County South of Organic Boulevard 13 Structoridge Avenue Wainut Creek Between Packet Drive Towe 14 Glympic Roulevard Wainut Creek Between Packet Drive Towe 15 Nains Street Wainut Creek South of Crec Drive 16 Nains Street Wainut Creek South of Crec Drive		,	. .		-	Date
3 Junc Center Drive Anticid Between Site VW Bamps and Jith Street 4 Gracia VW Bith Creek Between Dak Road and Bancroft Road 5 Driva Bith Road Union City/Hayward Between Dak Road and Bancroft Road 7 Dyrus Street Union City/Hayward Between Trestmore Drive Inc. 8 San Brann Avenue San Brann Avenue Ban Brann Avenue 9 Diverset Avenue Suisun City South of Castro Valley Rouleward 10 Suisun City South of Castro Valley Rouleward 13 Strohnige Avenue Albredo County South of Castro Valley Rouleward 14 Castro Valley Rouleward Wainu Creek West of Factworking Rouleward 15 South of Olympic Rouleward Wainu Creek South of Cince Drive 15 Mainis Street Wainu Creek South of Gravdowy 16 Mainis Street Wainu Creek South of Gravdowy 17 N Main Street Wainu Creek South of Gravdowy 18 Rouleward Concord Between Artice Matchand Bouleward 19	+	•			44,200	January 2015
4 grand valley Road Wainu Creek Between Oak Grove Road and Oak Road 5 Jrrest Boulevard Wainu Creek Between Abren Avenue and Central Road 19 Optighe Road Union City/Hayward Between Abren Avenue and Earkin Drive 8 Join Bruno Avenue Sam Bruno Between Crestmoor Drive to El Camino Real 9 Jin 12 Suiun City Eard To Anov Drive 10 Jourset Avenue Suiun City South of Pintal Drive 11 Cartro Valley Boulevard Alameda County South of Cartro Valley Boulevard 12 Norbridge Avenue Alameda County South of Cartro Valley Boulevard 13 Strobridge Avenue Alameda County South of Omyeic Boulevard 14 Olympic Boulevard Wainut Creek South of Omyeic Boulevard 15 Staffornia Boulevard Wainut Creek Between Parkder Drive and Pringle Avenue 19 Iroadway Wainut Creek Between Parkder Drive and Drive Abuevard 19 Iroadway Wainut Creek Between Neeule Avenue and Courtor Drive to El Carino Vale 19 Iroadway Wainut Creek Between Neeule Avenue and Doakand Boulevard 12 Dive Drive Wainut Creek South of Troadway	+			· ·	15,000	October 2014 October 2014
S Treat Boulevard Wahru Creek Between Oak Road and Bancoft Road 9 Ovrig Street Union City/Hayward Between Whipple Road and Ratekin Drive 9 San Bruno Avenue San Bruno Avenue San Bruno Avenue 9 Shi 12 Suikun City Sat of Snow Drive 10 Duriset Avenue Suikun City Sot of Privat Drive 11 Castro Valley Boulevard Alameda County West of Privat Drive 12 Norbridge Avenue Alameda County South of Castro Valley Boulevard 13 Drobridge Avenue Alameda County South of Castro Valley Boulevard 14) Olympic Boulevard Wahrut Creek West of Scalfornia Boulevard 15) Solaffornia Boulevard Wahrut Creek Between Parkside Drive and Pringle Avenue 14) Nam Street Wahrut Creek Between Duris doulevard 12) Norbridge Avenue Wahrut Creek Between Duris doulevard 13) Brobel Boulevard Wahrut Creek Between Duris doulevard 14) Norbridge Mawu Wahrut Creek Between Duris doulevard 12) Druch Duris Wahrut Creek Between Duris doulevard 13) Strot Duris Wahrut Creek Between Du	+				47,200	November 2014
6 Mingle Road Union City/Hayward Between Aren Avenue and Ratekin Drive 8 Ban Bruno Avenue San Bruno Between Crestmoor Drive to El Camino Real 9 SR-12 Suisun City Fast 15 mov Drive 10 Sunset Avenue Suisun City Fast 15 mov Drive 11 Strubridge Avenue Alarenda County Sorth of Firstal Drive 12 Norbridge Avenue Alarenda County Sorth of Castro Valley Boulevard 13 Strubridge Avenue Alarenda County Sorth of Castro Valley Boulevard 13 Strubridge Avenue Maneda County Sorth of Castro Valley Boulevard 14 Opropic Boulevard Wainut Creek Setween Newell Avenue and Olympic Boulevard 15 Salario Street Wainut Creek Setween Newell Avenue Setween Avenue Avenue and Olympic Boulevard 16 Ind Ubio Boulevard Wainut Creek Setween Newell Avenue Setween Avenue and Olympic Boulevard 17 Nain Street Wainut Creek Setween Newell Avenue Setween Avenue 13 Rot Stabio Boulevard Wainut Creek Setween Nuto	+				48,000	November 2014
S Between Crestmoor Drive to El Camino Real 9 SPL2 Suisun City East O Sow Drive 10 Sunsat Avenue Suisun City East O Sow Drive 11 Control Research Alameda County Yest O Research 12 Northodge Avenue Alameda County South of Castro Valley Boulevard 13 Strobridge Avenue Alameda County West of Scalifornia Boulevard 14 Dympic Boulevard Walnut Creek Between Newell Avenue Bit Strobridge Avenue 13 Strobridge Avenue Walnut Creek Between Newell Avenue Bit Newell Avenue 13 Nains Street Walnut Creek South of Droadway Bit Nubio Boulevard 21 Okto Dubio Boulevard Walnut Creek South of Droadway Bit Dubio Boulevard 22 Kiter Pass Road Concord Between Michage Boulevard Bit Dubio Boulevard 23 Kiter Pass Road Concord Between South South Orse Tail Bit Dubio South	+				27,400	October 2014
9 Spiral Sulyun City East of Snow Prive 10 Sunset Avenue Sulyun City South of Printal Drive 11 Castro Valley Boulevard Alameda County South of Castro Valley Boulevard 13 Storbridge Avenue Alameda County South of Castro Valley Boulevard 13 Storalfornia Boulevard Walnut Creek South of Orympic Boulevard 14 Drympic Boulevard Walnut Creek Between Nervert Avenue and Orympic Boulevard 15 Staffornia Boulevard Walnut Creek Between Parside Driver and Pringle Avenue 13 Broadway Walnut Creek South of Struct Avenue Walnut Creek 13 Broadway Walnut Creek Storf of Nain Street Oktoreak 12 Oktor Walnut Creek Between Locus Street and Oakland Boulevard 23 Malnut Street Walnut Creek Between Avenue and Concord Boulevard 24 Forci Chicago Highway Concord Between Sunset Avenue and Concord Boulevard 24 Forci Chicago Highway Concord Between Grant Street and Grant Street 25	'	Dyer Street		Between Whipple Road and Ratekin Drive	28,300	October 2014
Lib South of Pintal Drive Li Castro Valley Boulevard Alameda County South of Castro Valley Boulevard Li Detroridge Avenue Alameda County South of Castro Valley Boulevard Li Olympic Boulevard Walnut Creek West of S. California Boulevard Li Olympic Boulevard Walnut Creek South of Olympic Boulevard Li Olympic Boulevard Walnut Creek Between Revell Avenue Li Main Street Walnut Creek Between Revell Avenue Li Nain Street Walnut Creek Between Revell Avenue Li Nain Street Walnut Creek Between Internet Network Li Victorive Walnut Creek Between Locusi Street and Oxhand Boulevard Li Victorive Walnut Creek Between Locusi Street and Oxhand Boulevard Li Victorive Walnut Creek Between Locusi Street and Oxhand Boulevard Li Victorive Walnut Creek Between Michage Roulevard and Concord Li Victorive Walnut Creek Between Michage Roulevard and Concord Li Victorive Walnut Creek Between Contro Street and Oxhand Boulevard Li Victorive Destreet Oxhand	3	San Bruno Avenue	San Bruno	Between Crestmoor Drive to El Camino Real	12,600	October 2014
11 Cartor Valley Boulevard Alameda County West of Redwood Road 13 Extrabulation of Cartor Valley Boulevard 14 Obympic Boulevard Wainut Creek South of Cartor Valley Boulevard 15 Scalifornia Boulevard Wainut Creek South of Colving Boulevard 15 Scalifornia Boulevard Wainut Creek Between Naveila Venue and Olympic Boulevard 17 Main Street Wainut Creek Between Naveila Venue and Olympic Boulevard 18 Newell Avenue Wainut Creek South of Civic Drive and Pringle Avenue 19 Broadway Wainut Creek Between Nichigm Street 20 12 Civic Drive Wainut Creek Between Michigm Street and Concord Boulevard 23 Yrgacio Valley Road Concord Between Michigm Street and Concord Boulevard 23 Yrgacio Valley Road Concord Between Forman Street and Bank of America Ped Xing 24 Ford Chickge Highway Concord Between Contra Street and Bank of America Ped Xing 23 Wainut Creek South Annon Between Contra Street and Calacia Doriver 23 Wainut Creek South Annon Between Cartor Street and Calaci)	SR-12	Suisun City	East of Snow Drive	27,900	October 2014
12 Strobridge Avenue Alameds County South of Castro Valley Boulevard 13 Strobridge Avenue Alameds County South of Castro Valley Boulevard 14 Diympic Boulevard Wainut Creek South of Ohympic Boulevard 15 California Boulevard Wainut Creek Between Newali Avenue and Ohympic Boulevard 17 Main Street Wainut Creek Between Newali Avenue and Ohympic Boulevard 18 Nevali Avenue Wainut Creek South of Civic Drive 20 Mto Diablo Boulevard Wainut Creek South of Civic Drive 21 Kirker Pass Road Concord Between Narka Avenue and Concord Boulevard 22 Kirker Pass Road Concord Between Sunst Avenue and Concord Boulevard 23 Kirker Pass Road Concord Between First and Grant Street 24 Port Chicage Irglway Concord Between First and Carins Street 23 Constra Maine Between First and Carins Street Boakind 24 Port Chicage Irglway South Street and Carins Street 25 Constra Street and Carins Street D	+		Suisun City		,	October 2014
The Stronge Avenue Aameda Country South of Castro Valley Boulevard 14 Ohrmpic Boulevard Walnut Creek South of Ohrmpic Boulevard 15 S California Boulevard Walnut Creek South of Ohrmpic Boulevard 16 Main Street Walnut Creek Between Newell Avenue and Ohrmpic Boulevard 17 Main Street Walnut Creek South of Broadway 18 Newell Avenue Walnut Creek South of Cric Drive 20 Mt Diablo Boulevard Walnut Creek Between Nachale Doulevard 21 Cvic Drive Walnut Creek Walnut Creek Between Nachale Doulevard 22 Kirker Pass Road Concord Between Michigan Boulevard Doulevard 23 Wancio Valley Road Concord Between Softas Street and Grant Street Doulevard 23 Concord Boulevard Concord Between Carlos Street and Carnt Street Dake Street 24 Port Chicago Highway Concord Between Nachale Street and Lakeige Drive Dake Street 24 Concord Boulevard Sont San Fancios Between Fast Street and Carnt Street Dake Street 25 Concord Boulevard Sont San Fancios Between Machue Nervea and Street And Street And Stree	+	,			20,900	October 2014
14 Opympic Boulevard Walnut Creek West of S. California Boulevard 15 Scalifornia Boulevard Walnut Creek Between Newell Avenue and Olympic Boulevard 17 Main Street Walnut Creek Between Newell Avenue and Olympic Boulevard 18 Nevell Avenue Walnut Creek Between Newell Avenue and Olympic Boulevard 19 Broadway Walnut Creek South of Civic Drive Main Street 21 Civic Drive Walnut Creek South of Civic Drive and Olk Irker Pass Road Concord Between Kirkwood Drive and Olk Irker Pass Road 23 Kirker Pass Road Concord Between Sunset Avenue and Concord Olvevard 24 Port Chicage Irghway Concord Between Mit Diablo Street and Grant Street 26 Carlyton Road Concord Between Rollinger Caryon Road and Dougherty Road 27 Concord Boulevard Sont Ramon Between Rollinger Caryon Road and Dougherty Road 29 Concord Boulevard South San Francisco Between Rollinger Caryon Road and Dougherty Road 29 Concord Boulevard South San Francisco Between Rollinger Caryon Road and Dougherty Road 20 South San Francisco Between	-		,		,	October 2014
15 Salifornia Boulevard Walnut Creek South of Dympic Boulevard 16 Shain Street Walnut Creek Between Parkide Drive and Pringle Avenue 18 Newell Avenue Walnut Creek South of Broadway 20 Mt Diablo Boulevard Walnut Creek South of Civic Drive 21 Dirth Diablo Boulevard Walnut Creek Between Nexults Toret 21 Dirth Diablo Boulevard Walnut Creek Between Nichigan Street 22 Kirker Pass Road Concord Between Michigan Boulevard 23 Ygnacio Yallev Road Concord Between Michigan Boulevard 24 Port Chicago Highway Concord Between Michigan Boulevard Concord 25 Willow Pass Road Concord Between Form Street and Bank of America Ped Xing 27 Concord Boulevard Son Ramon Between Form Street and Lakeside Drive 29 Concord Street and Street an	-	0			7,000	October 2014
16 S Main Street Walnut Creek Between Newell Avenue and Dympic Boulevard 17 N Main Street Walnut Creek South of Broadway 19 Broadway Walnut Creek South of Civic Drive 20 Mt Diablo Boulevard Walnut Creek South of Iroadway 19 Broadway Walnut Creek Between Locus Street and Oakland Boulevard 21 Civic Drive Walnut Creek Between Nichigan Boulevard and Crystal Boulevard 22 Kirker Pass Road Concord Between Michigan Boulevard and Crystal Boulevard 23 Wancio Valley Road Concord Between Michigan Boulevard and Crystal Boulevard 25 Willow Pass Road Concord Between Contax Street and Grant Street 26 Clayton Road Son Ramon Between Colfax Street and Grant Street 29 (Crow Canyon Road San Ramon Between Colfax Street and 12th Street 29 (Crow Canyon Road San Ramon Between Pain Crande and Dougherty Road 30 14th Street Oakland Between Kitter and 3th Street 31 Gak Street Oakland Between Chitter and 3th Street 32 South Anyort Boulevard South San Francisco Between Chitter and Street and 12th Street 33 Sat Grand Avenue South San Francisco Between Rama	+				23,100 21,000	November 2014 November 2014
117 Namin Street Walnut Creek Between Parkside Drive and Pringle Avenue 18 Newell Avenue Walnut Creek South of Broadway 20 MID Table Boulevard Walnut Creek South of Cirk Drive 21 Cirk Drive Walnut Creek Between Incurst Street and Oakland Boulevard 22 Kirker Pass Road Concord Between Kirkwood Drive and Old Kirker Pass Road 23 Ygnacio Valley Road Concord Between Kirkwood Drive and Concord Between Michage Boulevard and Crystal Boulevard 24 Fort Chicago Highway Concord Between Grant Street and Grant Street 26 Clayton Road Concord Between Grant Street and Grant Street 28 Kotsta Boulevard Concord Between Grant Street and Grant Street 29 Circox Canyon Road San Ramon Between Rand Iron Horse Trail 29 Circox Canyon Road San Ramon Between Rand Dubugue Avenue 30 Jakth Street Oakland Between Point Grands and Dubugue Avenue 31 Dak Street Oakland Between Point Grands and Dubugue Avenue 32 South San Francisco Between Point Grands and Dubugue Avenue 34 Airport Boulevard South San Francisco Between Ramona Street and Webster Street 35	-			, ,	15,600	November 2014
118 Newell Avenue Walnut Creek South of Divic Drive 129 Braadway Walnut Creek Setth of Divic Drive 20 McDiablo Boulevard Walnut Creek Between Locust Street and Oakland Boulevard 21 Cirkic Drive Walnut Creek West of N Main Street 21 Cirkic Drive Walnut Creek West of N Main Street 22 Kirker Pass Road Concord Between Michigan Boulevard and Crystal Boulevard 23 Yapacio Valley Road Concord Between Grant Street and Bank of America Ped Xing 25 Concord Boulevard Concord Between Colfax Street and Carnit Street 26 Concord Boulevard Concord Boulevard Concord Boulevard 27 Concord Boulevard San Ramon Between Colfax Street and 12nh Street 28 Alcosta Boulevard San Ramon Between Point Grande and Doubuerty Road 30 Hath Street Oakland Between Point Grande and Doubuerty Road 33 Last Grand Avenue South San Francisco Between Randa Street and Yaban Xenue 34 Airport Boulevard	+					November 2014
19 Broadway Walnut Creek Sorth of Civic Drive 20 Mt Diablo Boulevard Walnut Creek Between Locus Street and Okland Boulevard 21 Civic Drive Walnut Creek West of N Main Street 22 Kirker Pass Road Concord Between Kirkwood Drive and Old Kirker Pass Road 23 Ygnacio Valley Road Concord Between Michigen Boulevard and Crystal Boulevard 24 Port Chicago Highway Concord Between Sunset Avenue and Concord Boulevard 25 Concord Boulevard Concord Between Fields Date Street and Grant Street 26 Concord Boulevard Concord Between Fields Date Street and Grant Street 27 Concord Boulevard San Ramon Between Fields Date Street and Cascide Drive 29 Concord Boulevard Concord Between Fields Date Street and Cascide Drive 29 Strat Avenue Oakland Between Fields Drive and Dubugue Avenue 20 Street Oakland Between Point Grande and Dubugue Avenue 23 Strat Grand Avenue South San Francisco Between Point Grande and Poubugue Avenue 23 Strat Grand Avenue Palo Ato Between Fields Moure and N Access Road 26 El Carnino Real South San Francisco Between Fields Avenue and Vaceus Str	-			~	-	November 2014
121 Civic Drive Walnut Creek West of N Main Street 222 Kirker Pass Road Concord Between Kirkwood Drive and Old Kirker Pass Road 231 Ygnacio Valley Koad Concord Between Sunset Avenue and Concord Bollevard 24 Port Chicago Highway Concord Between Tobalo Street and Grant Street 250 Clayton Road Concord Between Coffax Street and Grant Street 262 Clayton Road Concord Between F-680 and Iron Horse Trail 292 Concord Bollevard San Ramon Between 660 and Iron Horse Trail 293 Concord Road San Ramon Between 660 and Iron Horse Trail 294 Coxta Boulevard San Ramon Between Adduck Drive and Goff Link Road 203 Diath Street Oakland Between Ford Adduck Drive and Goff Link Road 203 Bats Grand Avenue South San Francisco Between Hickey Boulevard and N Access Road 215 South Airport Boulevard South San Francisco Between Rimona Street and Wester Street 219 Hamitton Avenue Palo Alto Between Rioma Street and Wester Street <tr< td=""><td>+</td><td></td><td></td><td></td><td>,</td><td>November 2014</td></tr<>	+				,	November 2014
222 Kirker Pass Road Concord Between Kirkwood Drive and Old Kirker Pass Road 233 Ygnacio Valley Road Concord Between Michigan Boulevard and Crystal Boulevard 244 Port Chicago Highway Concord Between Michigan Boulevard 25 Willow Pass Road Concord Between Names Xereet and Bank of America Ped Xing 26 Concord Boulevard Concord Between Cafrax Street and Grant Street 28 Alcosta Boulevard Concord Between Cafrax Street and Rad Ad Dougherty Road 29 Crow Conyon Road San Ramon Between Street and Lakeside Drive 29 Crow Conyon Road San Ramon Between Castro Street and Lakeside Drive 30 Dak Street Oakland Between Tost Street and Bakeside Nerue 34 East Grand Avenue Oakland Between Tost Street and Sub Street 35 South Airport Boulevard South San Francisco Between Para Avenue and Baden Avenue 35 South San Francisco Between Ramona Street and Sub Street Street 38 36 Hamilton Avenue Palo Alto Between Paranos Street and Sub Wester Street)	Mt Diablo Boulevard	Walnut Creek	Between Locust Street and Oakland Boulevard	22,100	November 2014
123 Ygnacio Valley Road Concord Between Michigan Boulevard and Crystal Boulevard 24 Port Chicago Highway Concord Between Sunset Avenue and Concord control Vallevard 25 Willow Pass Road Concord Between Grant Street and Grant Street 26 Clayton Road Concord Between H680 and tron Horse Trail 27 Concord Boulevard San Ramon Between 1680 and tron Horse Trail 28 Actosta Boulevard San Ramon Between Cality Street Galdand 29 Crow Canyon Road San Ramon Between Grant Street Galdand 29 Street Galdand Between Grant Street and 12th Street 20 Glay Street Galdand Between Grant Avenue Galdand 29 Sth Avenue Galdand Between Foint Grande and Dubugue Avenue 34 Airport Boulevard South San Francisco Between Nick Street and Street and Nenue 35 South An Francisco Between Nick Street and Street and Neau Street 36 El Camino Real South San Francisco Between Ramona Street and Wester Street 37 Hamilton Avenue Palo Alto Between Ramona Street and Wester Street 38 University Avenue Palo Alto Between Ramona Street and Howard Avenue </td <td></td> <td>Civic Drive</td> <td>Walnut Creek</td> <td>West of N Main Street</td> <td>10,800</td> <td>November 2014</td>		Civic Drive	Walnut Creek	West of N Main Street	10,800	November 2014
24 Port Chicago Highway Concord Between Nut Diablo Street and Grant Street 1 25 Willow Pass Road Concord Between Carnt Street and Bank of America Ped Xing 26 Clayton Road Concord Between Carnt Street and Bank of America Ped Xing 27 Concord Boulevard San Ramon Between PedSo and Ino Horse Trail 29 Crow Canyon Road San Ramon Between PedSo and Iron Horse Trail 29 Crow Canyon Road San Ramon Between Robinger Canyon Road and Dougherty Road 30 14th Street Oakland Between Maddux Drive and Golf Links Road 31 Dak Street Oakland Between Maddux Drive and Golf Links Road 32 Batt Grand Avenue South San Francisco Between Rickey Boulevard and San Bruno Avenue 34 Airport Boulevard South San Francisco Between Ramona Street and Webster Street 39 Linkron Real South San Francisco Between Ramona Street and Webster Street 34 Juniversity Avenue Palo Alto Between Ramona Street and Webster Street 39 University Avenue Palo Alto Between Prospe	+		Concord		17,600	September 2014
25 Willow Pas Road Concord Between Mt Diablo Street and Grant Street 26 Clayton Road Concord Between Colfax Street and Bank of America Ped Xing 27 Concord Noad San Ramon Between Colfax Street and Grant Street 28 Alcosta Boulevard San Ramon Between Colfax Street and Carlx Street 30 lafk Street Oakland Between Castro Street and Carls Street and Golf Links Road 33 gask Avenue Oakland Between Rolm Madux Drive and Golf Links Road 34 Atrport Boulevard South San Francisco Between Point Grande and Dubuque Avenue 34 Atrport Boulevard South San Francisco Between Nerue South San Trancisco 35 South Airport Boulevard South San Francisco Between Ramona Street and Webster Street 36 El Camino Real South San Francisco Between Ramona Street and Webster Street 39 University Avenue Palo Alto Between Ramona Street and Webster Street 39 University Avenue Palo Alto Between Industrial Road and Old County Road 31 Gas Carlos Settween Prospect Street and Lavel Street Moraga Road 31 <td>3</td> <td>Ygnacio Valley Road</td> <td></td> <td>Between Michigan Boulevard and Crystal Boulevard</td> <td>,</td> <td>September 2014</td>	3	Ygnacio Valley Road		Between Michigan Boulevard and Crystal Boulevard	,	September 2014
26 Clayton Road Concord Between Grant Street and Bank of America Ped Xing 27 Concord Boulevard San Ramon Between Peds and Inor Horse Trail 29 Crow Canyon Road San Ramon Between Peds and Inor Horse Trail 29 Crow Canyon Road San Ramon Between Castro Street and Lakeside Drive 30 14th Street Oakland Between Castro Street and Lakeside Drive 32 Bats Grand Avenue Oakland Between Grand Xvenue and Gold Links Road 38 East Grand Avenue South San Francisco Between Grand Avenue and Baden Avenue 34 Airport Boulevard South San Francisco Between U.S. 101 NB ramps and N Access Road 36 El Camino Real South San Francisco Between Hickey Boulevard and San Bruno Avenue 37 Hamilton Avenue Palo Alto Between Hickey Boulevard Balast Grand Wenue 38 Lyton Avenue Palo Alto Between Laronto Real and Webster Street 39 University Avenue Palo Alto Between Industrial Road and Old County Road 41 Moraga Road Lafayette South forarga Bo	-					September 2014
27 Concord Boulevard Concord Between Colfax Street and Grant Street 28 Alcosta Boulevard San Ramon Between F680 and Iron Horse Trail 29 Crow Canyon Road San Ramon Between Bollinger Canyon Road and Dougherty Road 30 14th Street Oakland Between Bollinger Canyon Road and Dougherty Road 31 Oak Street Oakland Between Catro Street and Lakeside Drive 32 Bsth Avenue Oakland Between Madux Drive and Golf Links Road 33 Esst Grand Avenue South San Francisco Between Grand Avenue and Baden Avenue 34 Airport Boulevard South San Francisco Between Frand Xenue and Baden Avenue 35 South Airport Boulevard South San Francisco Between Ramona Street and Webster Street 37 Hamilton Avenue Palo Alto Between Earnon Real and Webster Street 39 University Avenue Palo Alto Between I Gamino Real and Webster Street 34 Mort Diablo Boulevard Lafayette South of Moraga Boulevard Lafayette 35 Sout Aros Avenue San Carlos Between Prospect Street and Laurel Street 34 Holly Street	+					September 2014
28 Alcosta Boulevard San Ramon Between 1-680 and Iron Horse Trail 29 Crow Canyon Road San Ramon Between Bollinger Canyon Road and Dougherty Road 30 14th Street Oakland Between Castro Street and Lakeside Drive 31 Dak Street Oakland Between Castro Street and Lakeside Drive 32 Bats Grand Avenue South San Francisco Between Point Grande and Dubuque Avenue 34 Airport Boulevard South San Francisco Between Point Grande Avenue and Baden Avenue 35 South Airport Boulevard South San Francisco Between Hickey Boulevard and San Bruno Avenue 36 El Camino Real South San Francisco Between Hickey Boulevard and San Bruno Avenue 36 El Camino Real South San Francisco Between Ramona Street and Webster Street 39 University Avenue Palo Alto Between Ramona Street and Webster Street 30 University Avenue Palo Alto Between Ramona Street and Webster Street 30 University Avenue Palo Alto Between Ramona Street and Webster Street 31 Moraga Road Lafayette Setween Ramona Street and Mebatstreet 34	-				,	September 2014
29 Crow Canyon Road San Ramon Between Bollinger Canyon Road and Dougherty Road 30 14h Street Oakland Between Castro Street and Lakeside Drive 31 Oak Street Oakland Between Castro Street and Lakeside Drive 32 Bast Grand Avenue Oakland Between Point Grande and Dubuque Avenue 33 East Grand Avenue South San Francisco Between Grand Avenue and Baden Avenue 35 South Airport Boulevard South San Francisco Between Hickey Boulevard and San Bruno Avenue 36 El Camino Real South San Francisco Between Hickey Boulevard and San Bruno Avenue 37 Hamilton Avenue Palo Alto Between Ramona Street and Webster Street 39 University Avenue Palo Alto Between El Camino Real and Webster Street 30 University Avenue Palo Alto Between Picane El Camino Real and Webster Street 40 Mt Diablo Boulevard Lafayette Between Prospect Street and Lare Street 42 San Carlos Between Prospect Street and Lare Street Calcans Avenue 43 San Carlos Between Pulman Avenue and Howard Avenue 44 Industrial Road San C	+					September 2014
30 14th Street Oakland Between Castro Street and Lakeside Drive 31 Oak Street Oakland Between Maddux Drive and Golf Links Road 32 98th Avenue Oakland Between Maddux Drive and Golf Links Road 34 Airport Boulevard South San Francisco Between Grand Avenue and Baden Avenue 35 South Airport Boulevard South San Francisco Between U.S. 101 NR armps and N Access Road 36 El Camino Real South San Francisco Between Ramona Street and Webster Street 31 Hamilton Avenue Palo Alto Between Ramona Street and Webster Street 39 University Avenue Palo Alto Between Lafayette Circle and First Street 34 Moraga Road Lafayette South of Moraga Boulevard 41 Moraga Road Lafayette South of Moraga Boulevard 42 San Carlos Between Pultan Avenue and Howard Avenue 44 Industrial Road San Carlos Between Pultan Avenue and Alameda De Las Pulgas 45 El Camino Real San Carlos Between Pultan Avenue and Alameda De Las Pulgas 46 Ralton Avenue San Carlos Between Bithedale Avenue <	+					September 2014 September 2014
31 Dak Street Dakland Between 6th Street and 12th Street 32 Bgth Avenue Oakland Between Maddux Drive and Golf Links Road 33 East Grand Avenue South San Francisco Between Point Grande and Dubuque Avenue 34 Airport Boulevard South San Francisco Between Dist, Grande and Dubuque Avenue 35 South Airport Boulevard South San Francisco Between Vist, Subulevard and San Bruno Avenue 36 El Camino Real South San Francisco Between Hickerg Boulevard and San Bruno Avenue 37 Hamilton Avenue Palo Alto Between Ramona Street and Webster Street 39 University Avenue Palo Alto Between Barons Street and Webster Street 40 Mt Diablo Boulevard Lafayette Between ILGamion Real and Webster Street 41 Moraga Road Lafayette South of Moraga Boulevard 42 San Carlos Between Brittan Avenue and Howard Avenue 43 Holly Street San Carlos Between Brittan Avenue and Howard Avenue 44 Industrial Road San Carlos Between Loritta Drive and Towen Drive 45 El Camino Real Cantros Between Namen	+				-	October 2014
32 98th Avenue Oakland Between Maddux Drive and Golf Links Road 33 East Grand Avenue South San Francisco Between Grand Avenue and Baden Avenue 34 Airport Boulevard South San Francisco Between Grand Avenue and Baden Avenue 35 South Airport Boulevard South San Francisco Between Ramona Street and Wester Street 36 El Camino Real South San Francisco Between Ramona Street and Wester Street 34 Hamilton Avenue Palo Alto Between Ramona Street and Wester Street 38 Lytton Avenue Palo Alto Between Lafavette Circle and First Street 34 Moraga Road Lafavette Between Industrial Road and Old County Road 41 Moraga Road Lafavette South of Moraga Boulevard 42 San Carlos Between Industrial Road and Old County Road 43 Industrial Road San Carlos Between Pullana Avenue and Howard Avenue 44 Industrial Road San Carlos Between Puleven and Tower Drive 46 Ralston Avenue San Carlos Between Puleven Alarey Avenue 47 Middlefield Road Mountain View Between Pule and Tower Drive<	+				9,700	October 2014
33 East Grand Avenue South San Francisco Between Grand Avenue and Baden Avenue 34 Airport Boulevard South San Francisco Between US. 101 NB ramps and NA Ccess Road 36 El Camino Real South San Francisco Between US. 101 NB ramps and NA Ccess Road 37 Hamilton Avenue Palo Alto Between Ramona Street and Webster Street 39 University Avenue Palo Alto Between Ramona Street and Webster Street 39 University Avenue Palo Alto Between El Camino Real and Webster Street 40 Mt Diablo Boulevard Lafayette Between Lafayette Circle and First Street 41 Moraga Road Lafayette South of Moraga Boulevard 42 San Carlos Between Industrial Road and Old County Road 43 Holly Street San Carlos Between Prospect Street and Laurel Street 44 Industrial Road San Carlos Between Prospect Street and Howard Avenue 45 El Camino Real San Carlos Between Prospect Street and Howard Avenue 46 Ralston Avenue San Carlos Between Prospect Street and Howard Avenue 47 Middlefield Road Mountain View <t< td=""><td>+</td><td></td><td></td><td></td><td>22,900</td><td>October 2014</td></t<>	+				22,900	October 2014
35 South Airport Boulevard South San Francisco Between Hickey Boulevard and San Bruno Avenue 36 El Camino Real South San Francisco Between Hickey Boulevard and San Bruno Avenue 37 Hamilton Avenue Palo Alto Between Ramona Street and Webster Street 38 Lytton Avenue Palo Alto Between Ramona Street and Webster Street 39 University Avenue Palo Alto Between El Camino Real and Webster Street 40 Mt Diablo Boulevard Lafayette Between El Camino Real and Webster Street 41 Moraga Road Lafayette South of Moraga Boulevard 42 San Carlos Avenue San Carlos Between Prospect Street and Laurel Street 43 Holly Street San Carlos Between Brittan Avenue and Howard Avenue 46 Ralston Avenue San Carlos Between Pullman Avenue and Alameda De Las Pulgas 45 El Camino Real San Carlos Between Niltan Avenue and Sycamore Avenue 48 Bithdale Avenue Mill Valley Between Pullman Avenue and Sycamore Avenue 48 Bithdale Avenue Maltand Between Ramue And Nameda De Las Pulgas 47 Midldefield Road	3	East Grand Avenue	South San Francisco		17,500	October 2014
36 EI Camino Real South San Francisco Between Ramona Street and Webster Street 37 Hamilton Avenue Palo Alto Between Ramona Street and Webster Street 38 Lytton Avenue Palo Alto Between Ramona Street and Webster Street 38 Lytton Avenue Palo Alto Between Ramona Street and Webster Street 39 University Avenue Palo Alto Between Lafayette Cleand First Street 40 Mt Diablo Boulevard Lafayette South of Moraga Boulevard 42 San Carlos Between Industrial Road and Old County Road 43 Holly Street San Carlos Between Brittan Avenue and Howard Avenue 44 Industrial Road San Carlos Between Brittan Avenue and Howard Avenue 45 El Camino Real San Carlos Between Preguson Drive and N Rengstorff Avenue 46 Ralston Avenue San Carlos Between Preguson Drive and N Rengstorff Avenue 46 Ralston Avenue Mill Valley Between Iama Avenue and Alameda De Las Pulgas 47 Middlefield Road Mountain View Between Parguson Drive and Tower Drive 48 Bithdale Avenue Mill Valley Between Alameda	ŀ	Airport Boulevard	South San Francisco	Between Grand Avenue and Baden Avenue	16,100	October 2014
37 Hamilton Avenue Palo Alto Between Ramona Street and Webster Street 38 Lytton Avenue Palo Alto Between Ramona Street and Webster Street 39 University Avenue Palo Alto Between El Camino Real and Webster Street 39 University Avenue Palo Alto Between El Camino Real and Webster Street 40 Mt Diablo Boulevard Lafayette Between Lafayette Circle and First Street 41 Moraga Road Lafayette Seuth of Moraga Boulevard 42 San Carlos Between Prospect Street and Laurel Street 43 Holly Street San Carlos Between Industrial Road and Old County Road 44 Industrial Road San Carlos Between Pullman Avenue and Howard Avenue 45 El Camino Real San Carlos Between Pullman Avenue and Alameda De Las Pulgas 47 Middlefield Road Mountain View Between Lomita Drive and Tower Drive 48 Bithdale Avenue Mill Valley Between Bithedale Avenue and Sycamore Avenue 49 Calirans Between Jane Avenue and Mareda Avenue 50 El Carnino Real Calirans Between Jane Avenue and MacArthure Boulevard	;	South Airport Boulevard	South San Francisco	Between U.S. 101 NB ramps and N Access Road	19,300	October 2014
38 Lytton Avenue Palo Alto Between Ramona Street and Webster Street 39 University Avenue Palo Alto Between Lafayette Circle and First Street 40 Mt Diablo Boulevard Lafayette Between Lafayette Circle and First Street 41 Moraga Road Lafayette South of Moraga Boulevard 42 San Carlos Avenue San Carlos Between Industrial Road and Old County Road 44 Industrial Road San Carlos Between Brittan Avenue and Howard Avenue 45 El Camino Real San Carlos Between Brittan Avenue and Howard Avenue 46 Ralston Avenue San Carlos Between Dullman Avenue and Howard Avenue 47 Middlefield Road Mountain View Between Drittan Avenue and Tower Drive 48 Bitthdale Avenue Mill Valley Between Alameda and MacArthur Boulevard 49 Camino Alto Mill Valley Between Alameda and MacArthur Boulevard 50 El Camino Real Caltrans Between Parte Avenue and Streat MacArthur Boulevard 51 fruitvale Avenue Oakland Between Lafayet MacArthur Boulevard 51 fruitvale Avenue Oakland Betwee	5	El Camino Real	South San Francisco	Between Hickey Boulevard and San Bruno Avenue	35,800	October 2014
39 University Avenue Palo Alto Between El Camino Real and Webster Street 40 Mt Diablo Boulevard Lafayette Between Lafayette Circle and First Street 41 Moraga Road Lafayette South of Moraga Boulevard 42 San Carlos Avenue San Carlos Between Prospect Street and Laurel Street 43 Holly Street San Carlos Between Brittan Avenue and Howard Avenue 45 El Camino Real San Carlos Between Brittan Avenue and Howard Avenue 46 Ralston Avenue San Carlos Between Dullman Avenue and Alameda De Las Pulgas 47 Middlefield Road Mountain View Between Pullman Avenue and Nameda De Las Pulgas 48 Bilthdale Avenue Mill Valley Between Lomita Drive and Tower Drive 49 Camino Alto Mill Valley Between Accolti Way and Quarry Road 51 Fruitvale Avenue Oakland Between Accolti Way and Quarry Road 52 International Boulevard Oakland Between Hall Road and Stratford Road 53 Stony Point Road Santa Rosa Between Hall Road and Stratford Road <t< td=""><td>+</td><td></td><td></td><td></td><td>9,200</td><td>April 2014</td></t<>	+				9,200	April 2014
40 Mt Diablo Boulevard Lafayette Between Lafayette Circle and First Street 41 Moraga Road Lafayette South of Moraga Boulevard 42 San Carlos Avenue San Carlos Between Prospect Street and Laurel Street 43 Holly Street San Carlos Between Industrial Road and Old County Road 44 Industrial Road San Carlos Between Brittan Avenue and Howard Avenue 45 El Camino Real San Carlos Between Pullman Avenue and Alameda De Las Pulgas 47 Middlefield Road Mountain View Between Perguson Drive and N Rengstorff Avenue 48 Bitthdale Avenue Mill Valley Between Blithedale Avenue and Sycamore Avenue 49 Camino Alto Mill Valley Between Alameda and MacArthur Boulevard 50 El Camino Real Caltrans Between Jane Avenue and Underwood Avenue 52 International Boulevard Oakland Between Paine Avenue and MacArthur Boulevard 52 International Boulevard Oakland Between Paine Avenue and MacArthur Boulevard 53 Harder Road Hayward Between Jane Avenue and MacArthur Boulevard 54 Indedr Road Sa	+				11,600	April 2014
41 Moraga Road Lafayette South of Moraga Boulevard 42 San Carlos Avenue San Carlos Between Prospect Street and Laurel Street 43 Holly Street San Carlos Between Industrial Road and Old Conty Road 44 Industrial Road San Carlos Between Brittan Avenue and Howard Avenue 45 El Camino Real San Carlos Between Brittan Avenue and Howard Avenue 46 Ralston Avenue San Carlos Between Brittan Avenue and Howard Avenue 48 Bittdale Avenue Mountain View Between Pullman Avenue and Nengstorff Avenue 48 Bitthdale Avenue Mill Valley Between Nittsedae Avenue and Sycamore Avenue 49 Camino Real Caltrans Between Alameda and MacArthur Boulevard 50 El Camino Real Caltrans Between Jane Avenue and Underwood Avenue 52 International Boulevard Oakland Between Jane Avenue and Underwood Avenue 53 Harder Road Hayward Between Jane Avenue and Caltravod Avenue 54 Inder Road Santa Rosa Between Jane Avenue and Underwood Avenue 54 Inder Road Hayward Between Partificatin R	+				19,100	April 2014
42 San Carlos Avenue San Carlos Between Prospect Street and Laurel Street 43 Holly Street San Carlos Between Industrial Road and Old County Road 44 Industrial Road San Carlos Between Brittan Avenue and Howard Avenue 45 El Camino Real San Carlos Between Brittan Avenue and Howard Avenue 46 Ralston Avenue San Carlos Between Pullman Avenue and Alameda De Las Pulgas 47 Middlefield Road Mountain View Between Pullman Avenue and Stamcard Avenue 48 Bithdale Avenue Mill Valley Between Pullman Avenue and Sycamore Avenue 48 Dittale Avenue Mill Valley Between Alameda and MacArthur Boulevard 50 El Camino Real Caltrans Between Alameda and MacArthur Boulevard 51 Fruitvale Avenue Oakland Between Alameda and MacArthur Boulevard 52 International Boulevard Oakland Between Paul Road and Stratford Road 53 Harder Road Hayward Between Coffey Lane and Range Avenue 54 Industrial Parkway Hayward Between Coffey Lane and Range Avenue 55 Stony Point Road Santa Rosa	+				17,000 19,500	September 2013 September 2013
43 Holly Street San Carlos Between Industrial Road and Old County Road 44 Industrial Road San Carlos Between Brittan Avenue and Howard Avenue 45 El Camino Real San Carlos Between Pullman Avenue and Howard Avenue 46 Ralston Avenue San Carlos Between Pullman Avenue and Nameda De Las Pulgas 47 Middlefield Road Mountain View Between Ferguson Drive and N Rengstorff Avenue 48 Blithdale Avenue Mill Valley Between Lomita Drive and Tower Drive 49 Camino Alto Mill Valley Between Accolti Way and Quarry Road 50 El Camino Real Caltrans Between Alameda and MacArthur Boulevard 51 Fruitvale Avenue Oakland Between 29th Avenue and 38th Avenue 53 Harder Road Hayward Between Jane Avenue and Underwood Avenue 54 Industrial Parkway Hayward Between Minth Street and Glenbrook Drive 55 Stony Point Road Santa Rosa Between Humboldt Avenue and King Street 55 Guerneville Road Santa Rosa Between Nenue Adwana Springs Road 60 Veterans Boulevard Redwood City Betw	+					October 2013
44 Industrial Road San Carlos Between Brittan Avenue and Howard Avenue 45 El Camino Real San Carlos Between Brittan Avenue and Howard Avenue 46 Ralston Avenue San Carlos Between Brittan Avenue and Alameda De Las Pulgas 47 Middlefield Road Mountain View Between Lomita Drive and N Rengstorff Avenue 48 Bilthdale Avenue Mill Valley Between Lomita Drive and Tower Drive 49 Camino Alto Mill Valley Between Bithtedale Avenue and Sycamore Avenue 50 El Camino Real Caltrans Between Alameda and MacArthur Boulevard 51 Fruitvale Avenue Oakland Between Jane Avenue and Underwood Avenue 53 Harder Road Hayward Between Hall Road and Stratford Road 54 Industrial Parkway Hayward Between Ventue and College Avenue 55 Stony Point Road Santa Rosa Between Hermoloft Avenue and King Street 55 Guerneville Road Santa Rosa Between Nuenol King Street 56 Guerneville Road Santa Rosa Between John Street Sep Petaluma Hill Road 60 Veterans Boulevard Redwood City	+				19,500	October 2013
45El Camino RealSan CarlosBetween Brittan Avenue and Howard Avenue46Ralston AvenueSan CarlosBetween Pullman Avenue and Alameda De Las Pulgas47Middlefield RoadMountain ViewBetween Pullman Avenue and N Rengstorff Avenue48Blithdale AvenueMill ValleyBetween Lomita Drive and Tower Drive49Camino AltoMill ValleyBetween Blithedale Avenue and Sycamore Avenue50El Camino RealCaltransBetween Alameda and MacArthur Boulevard51Fruitvale AvenueOaklandBetween Pullman Avenue and 38th Avenue53Harder RoadHaywardBetween Jameda and MacArthur Boulevard54Industrial ParkwayHaywardBetween Jane Avenue and Underwood Avenue55Stony Point RoadSanta RosaBetween W Ninth Street and Glenbrook Drive56Guerneville RoadSanta RosaBetween Jennings Avenue and King Street57Marlow RoadSanta RosaBetween Colgan Avenue and King Street58College AvenueSanta RosaBetween Colgan Avenue and Kawana Springs Road60Veterans BoulevardRedwood CityBetween John Glenn Drive and Market Street63Willow Pass RoadConcordBetween Diamond Boulevard and Gateway Boulevard64Clayton RoadConcordBetween Diamond Boulevard and Gateway Boulevard65Concord BoulevardConcordBetween Jennis Trail and Rail Road66Monument BoulevardConcordBetween Diamond Boulevard and Gateway Boulevard66	-			,	16,600	October 2013
46Ralston AvenueSan CarlosBetween Pullman Avenue and Alameda De Las Pulgas47Middlefield RoadMountain ViewBetween Ferguson Drive and N Rengstorff Avenue48Blithdale AvenueMill ValleyBetween Lomita Drive and Tower Drive49Camino AltoMill ValleyBetween Blithedale Avenue and Sycamore Avenue50El Camino RealCaltransBetween Alameda and MacArthur Boulevard51Fruitvale AvenueOaklandBetween Alameda and MacArthur Boulevard52International BoulevardOaklandBetween Jane Avenue and 38th Avenue53Harder RoadHaywardBetween Hall Road and Stratford Road54Industrial ParkwayHaywardBetween Hall Road and Stratford Road55Stony Point RoadSanta RosaBetween Coffey Lane and Range Avenue56Guerneville RoadSanta RosaBetween Forguan Avenue and College Avenue57Marlow RoadSanta RosaBetween Coffey Lane and Range Avenue58College AvenueSanta RosaBetween Colgan Avenue and Kawana Springs Road60Veterans BoulevardRedwood CityBetween John Glenn Drive and Market Street59Petaluma Hill RoadSanta RosaBetween John Glenn Drive and Gateway Boulevard61Spruce AvenueSouth San FranciscoBetween John Glenn Drive and Market Street63Willow Pass RoadConcordBetween Diamond Boulevard and Gateway Boulevard64Clayton RoadConcordBetween Diamond Boulevard and Gateway Boulevard<	;	El Camino Real			,	October 2013
48Blithdale AvenueMill ValleyBetween Lomita Drive and Tower Drive49Camino AltoMill ValleyBetween Blithedale Avenue and Sycamore Avenue50El Camino RealCaltransBetween Alameda and MacArthur Boulevard51Fruitvale AvenueOaklandBetween Alameda and MacArthur Boulevard52International BoulevardOaklandBetween 29th Avenue and 38th Avenue53Harder RoadHaywardBetween Jane Avenue and Underwood Avenue54Industrial ParkwayHaywardBetween Hall Road and Stratford Road55Stony Point RoadSanta RosaBetween Coffey Lane and Range Avenue56Guerneville RoadSanta RosaBetween Coffey Lane and Range Avenue57Marlow RoadSanta RosaBetween Colgan Avenue and King Street59Petaluma Hill RoadSanta RosaBetween Colgan Avenue and Kawana Springs Road60Veterans BoulevardRedwood CityBetween Centennial Trail and Rail Road Avenue61Spruce AvenueConcordBetween Diamond Boulevard and Gateway Boulevard63Willow Pass RoadConcordBetween Diamond Boulevard and Gateway Boulevard64Clayton RoadConcordBetween Pine Street and Ayers Road65Concord BoulevardConcordBetween Pine Street and Bailey Road66Monument BoulevardConcordBetween David Avenue and Ygnacio Valley HS Driveway	;	Ralston Avenue		Between Pullman Avenue and Alameda De Las Pulgas	25,400	January 2014
49Camino AltoMill ValleyBetween Blithedale Avenue and Sycamore Avenue50El Camino RealCaltransBetween Accolti Way and Quarry Road51Fruitvale AvenueOaklandBetween Alameda and MacArthur Boulevard52International BoulevardOaklandBetween 29th Avenue and 38th Avenue53Harder RoadHaywardBetween Jane Avenue and Underwood Avenue54Industrial ParkwayHaywardBetween Hall Road and Stratford Road55Stony Point RoadSanta RosaBetween W Ninth Street and Glenbrook Drive56Guerneville RoadSanta RosaBetween Coffey Lane and Range Avenue57Marlow RoadSanta RosaBetween Innings Avenue and King Street59Petaluma Hill RoadSanta RosaBetween Colgan Avenue and Kawana Springs Road60Veterans BoulevardRedwood CityBetween Centennial Trail and Rail Road Avenue61Spruce AvenueSouth San FranciscoBetween John Glenn Drive and Market Street63Willow Pass RoadConcordBetween John Glenn Drive and Market Street64Clayton RoadConcordBetween Nin Street and Ayers Road65Concord BoulevardConcordBetween Pine Street and Bailey Road64ConcordBetween Nursery Lane and Walters Way67Oak Grove RoadConcordBetween Nursery Lane and Walters Way	'	Middlefield Road	Mountain View	Between Ferguson Drive and N Rengstorff Avenue	12,400	September 2013
50El Camino RealCaltransBetween Accolti Way and Quarry Road51Fruitvale AvenueOaklandBetween Alameda and MacArthur Boulevard52International BoulevardOaklandBetween 29th Avenue and 38th Avenue53Harder RoadHaywardBetween Jane Avenue and Underwood Avenue54Industrial ParkwayHaywardBetween Hall Road and Stratford Road55Stony Point RoadSanta RosaBetween W Ninth Street and Glenbrook Drive56Guerneville RoadSanta RosaBetween Coffey Lane and Range Avenue57Marlow RoadSanta RosaBetween Humboldt Avenue and King Street59Petaluma Hill RoadSanta RosaBetween Colgan Avenue and Kawana Springs Road60Veterans BoulevardRedwood CityBetween Centennial Trail and Rail Road Avenue61Spruce AvenueSouth San FranciscoBetween Dohn Glenn Drive and Market Street63Willow Pass RoadConcordBetween Pine Street and Ayers Road64Clayton RoadConcordBetween Nursery Lane and Walters Way67Oak Grove RoadConcordBetween Nursery Lane and Walters Way	-				30,100	November 2013
51Fruitvale AvenueOaklandBetween Alameda and MacArthur Boulevard52International BoulevardOaklandBetween 29th Avenue and 38th Avenue53Harder RoadHaywardBetween Jane Avenue and Underwood Avenue54Industrial ParkwayHaywardBetween Hall Road and Stratford Road55Stony Point RoadSanta RosaBetween W Ninth Street and Glenbrook Drive56Guerneville RoadSanta RosaBetween Coffey Lane and Range Avenue57Marlow RoadSanta RosaBetween Jennings Avenue and College Avenue58College AvenueSanta RosaBetween Lumboldt Avenue and King Street59Petaluma Hill RoadSanta RosaBetween Colgan Avenue and Kwana Springs Road60Veterans BoulevardRedwood CityBetween Centennial Trail and Rail Road Avenue62Concord AvenueSouth San FranciscoBetween John Glenn Drive and Market Street63Willow Pass RoadConcordBetween Diamond Boulevard and Gateway Boulevard64Clayton RoadConcordBetween Nursery Lane and Walters Way65Concord BoulevardConcordBetween Nursery Lane and Walters Way	+			,	19,300	October 2013
52International BoulevardOaklandBetween 29th Avenue and 38th Avenue53Harder RoadHaywardBetween Jane Avenue and Underwood Avenue54Industrial ParkwayHaywardBetween Hall Road and Stratford Road55Stony Point RoadSanta RosaBetween W Ninth Street and Glenbrook Drive56Guerneville RoadSanta RosaBetween Coffey Lane and Range Avenue57Marlow RoadSanta RosaBetween Jennings Avenue and College Avenue58College AvenueSanta RosaBetween Jennings Avenue and King Street59Petaluma Hill RoadSanta RosaBetween Colgan Avenue and Kwana Springs Road60Veterans BoulevardRedwood CityBetween Centennial Trail and Rail Road Avenue61Spruce AvenueSouth San FranciscoBetween John Glenn Drive and Market Street63Willow Pass RoadConcordBetween Diamond Boulevard and Gateway Boulevard64Clayton RoadConcordBetween Nursery Lane and Walters Way67Oak Grove RoadConcordBetween Nursery Lane and Walters Way	+				38,400	November 2013
53Harder RoadHaywardBetween Jane Avenue and Underwood Avenue54Industrial ParkwayHaywardBetween Hall Road and Stratford Road55Stony Point RoadSanta RosaBetween W Ninth Street and Glenbrook Drive56Guerneville RoadSanta RosaBetween Coffey Lane and Range Avenue57Marlow RoadSanta RosaBetween Jennings Avenue and College Avenue58College AvenueSanta RosaBetween Humboldt Avenue and King Street59Petaluma Hill RoadSanta RosaBetween Colgan Avenue and Kawana Springs Road60Veterans BoulevardRedwood CityBetween Contennial Trail and Rail Road Avenue61Spruce AvenueSouth San FranciscoBetween John Glenn Drive and Market Street62Concord AvenueConcordBetween Diamond Boulevard and Gateway Boulevard64Clayton RoadConcordBetween Nursery Lane and Ayers Road65Concord BoulevardConcordBetween Nursery Lane and Walters Way67Oak Grove RoadConcordBetween Nursery Lane and Walters Way	-					September 2013
54Industrial ParkwayHaywardBetween Hall Road and Stratford Road55Stony Point RoadSanta RosaBetween W Ninth Street and Glenbrook Drive56Guerneville RoadSanta RosaBetween Coffey Lane and Range Avenue57Marlow RoadSanta RosaBetween Jennings Avenue and College Avenue58College AvenueSanta RosaBetween Humboldt Avenue and King Street59Petaluma Hill RoadSanta RosaBetween Colgan Avenue and Kawana Springs Road60Veterans BoulevardRedwood CityBetween Whipple Avenue and Woodside Road61Spruce AvenueSouth San FranciscoBetween John Glenn Drive and Market Street62Concord AvenueConcordBetween Diamond Boulevard and Gateway Boulevard64Clayton RoadConcordBetween Pine Street and Ayers Road65Concord BoulevardConcordBetween Nursery Lane and Walters Way67Oak Grove RoadConcordBetween David Avenue and Ygnacio Valley HS Driveway	+					September 2013
55Stony Point RoadSanta RosaBetween W Ninth Street and Glenbrook Drive56Guerneville RoadSanta RosaBetween Coffey Lane and Range Avenue57Marlow RoadSanta RosaBetween Jennings Avenue and College Avenue58College AvenueSanta RosaBetween Humboldt Avenue and King Street59Petaluma Hill RoadSanta RosaBetween Colgan Avenue and Kawana Springs Road60Veterans BoulevardRedwood CityBetween Colgan Avenue and Woodside Road61Spruce AvenueSouth San FranciscoBetween John Glenn Drive and Market Street62Concord AvenueConcordBetween Diamond Boulevard and Gateway Boulevard64Clayton RoadConcordBetween Pine Street and Ayers Road65Concord BoulevardConcordBetween Nursery Lane and Walters Way67Oak Grove RoadConcordBetween David Avenue and Ygnacio Valley HS Driveway	-				25,000 20,400	September 2013
56Guerneville RoadSanta RosaBetween Coffey Lane and Range Avenue57Marlow RoadSanta RosaBetween Jennings Avenue and College Avenue58College AvenueSanta RosaBetween Humboldt Avenue and King Street59Petaluma Hill RoadSanta RosaBetween Colgan Avenue and Kawana Springs Road60Veterans BoulevardRedwood CityBetween Whipple Avenue and Woodside Road61Spruce AvenueSouth San FranciscoBetween Centennial Trail and Rail Road Avenue62Concord AvenueConcordBetween Diamond Boulevard and Gateway Boulevard63Willow Pass RoadConcordBetween Pine Street and Ayers Road64Clayton RoadConcordBetween West Street and Bailey Road65Concord BoulevardConcordBetween Nursery Lane and Walters Way67Oak Grove RoadConcordBetween David Avenue and Ygnacio Valley HS Driveway	-		,		,	September 2013 September 2013
57Marlow RoadSanta RosaBetween Jennings Avenue and College Avenue58College AvenueSanta RosaBetween Humboldt Avenue and King Street59Petaluma Hill RoadSanta RosaBetween Colgan Avenue and Kawana Springs Road60Veterans BoulevardRedwood CityBetween Whipple Avenue and Woodside Road61Spruce AvenueSouth San FranciscoBetween Centennial Trail and Rail Road Avenue62Concord AvenueConcordBetween John Glenn Drive and Market Street63Willow Pass RoadConcordBetween Diamond Boulevard and Gateway Boulevard64Clayton RoadConcordBetween West Street and Ayers Road65Concord BoulevardConcordBetween Nursery Lane and Walters Way66Monument BoulevardConcordBetween David Avenue and Walters Way67Oak Grove RoadConcordBetween David Avenue and Ygnacio Valley HS Driveway	+	,			25,100	September 2013
58College AvenueSanta RosaBetween Humboldt Avenue and King Street59Petaluma Hill RoadSanta RosaBetween Colgan Avenue and Kawana Springs Road60Veterans BoulevardRedwood CityBetween Whipple Avenue and Woodside Road61Spruce AvenueSouth San FranciscoBetween Centennial Trail and Rail Road Avenue62Concord AvenueConcordBetween John Glenn Drive and Market Street63Willow Pass RoadConcordBetween Diamond Boulevard and Gateway Boulevard64Clayton RoadConcordBetween Pine Street and Ayers Road65Concord BoulevardConcordBetween West Street and Bailey Road66Monument BoulevardConcordBetween Nursery Lane and Walters Way67Oak Grove RoadConcordBetween David Avenue and Ygnacio Valley HS Driveway	+				20,600	September 2013
59Petaluma Hill RoadSanta RosaBetween Colgan Avenue and Kawana Springs Road60Veterans BoulevardRedwood CityBetween Whipple Avenue and Woodside Road61Spruce AvenueSouth San FranciscoBetween Centennial Trail and Rail Road Avenue62Concord AvenueConcordBetween John Glenn Drive and Market Street63Willow Pass RoadConcordBetween Diamond Boulevard and Gateway Boulevard64Clayton RoadConcordBetween Pine Street and Ayers Road65Concord BoulevardConcordBetween West Street and Bailey Road66Monument BoulevardConcordBetween Nursery Lane and Walters Way67Oak Grove RoadConcordBetween David Avenue and Ygnacio Valley HS Driveway	+			•	,	September 2013
60Veterans BoulevardRedwood CityBetween Whipple Avenue and Woodside Road61Spruce AvenueSouth San FranciscoBetween Centennial Trail and Rail Road Avenue62Concord AvenueConcordBetween John Glenn Drive and Market Street63Willow Pass RoadConcordBetween Diamond Boulevard and Gateway Boulevard64Clayton RoadConcordBetween Pine Street and Ayers Road65Concord BoulevardConcordBetween West Street and Bailey Road66Monument BoulevardConcordBetween Nursery Lane and Walters Way67Oak Grove RoadConcordBetween David Avenue and Ygnacio Valley HS Driveway	+				14,900	September 2013
61 Spruce Avenue South San Francisco Between Centennial Trail and Rail Road Avenue 62 Concord Avenue Concord Between John Glenn Drive and Market Street 63 Willow Pass Road Concord Between Diamond Boulevard and Gateway Boulevard 64 Clayton Road Concord Between Pine Street and Ayers Road 65 Concord Between West Street and Bailey Road 66 Monument Boulevard Concord Between Nursery Lane and Walters Way 67 Oak Grove Road Concord Between David Avenue and Ygnacio Valley HS Driveway	+				10,200	October 2013
63 Willow Pass Road Concord Between Diamond Boulevard and Gateway Boulevard 64 Clayton Road Concord Between Pine Street and Ayers Road 65 Concord Boulevard Concord Between West Street and Bailey Road 66 Monument Boulevard Concord Between Nursery Lane and Walters Way 67 Oak Grove Road Concord Between David Avenue and Ygnacio Valley HS Driveway	Ĵ	Spruce Avenue			17,500	October 2013
64 Clayton Road Concord Between Pine Street and Ayers Road 65 Concord Boulevard Concord Between West Street and Bailey Road 66 Monument Boulevard Concord Between Nursery Lane and Walters Way 67 Oak Grove Road Concord Between David Avenue and Ygnacio Valley HS Driveway	+		Concord	Between John Glenn Drive and Market Street	36,000	October 2013
65 Concord Boulevard Concord Between West Street and Bailey Road 66 Monument Boulevard Concord Between Nursery Lane and Walters Way 67 Oak Grove Road Concord Between David Avenue and Ygnacio Valley HS Driveway	+				32,800	October 2013
66 Monument Boulevard Concord Between Nursery Lane and Walters Way 67 Oak Grove Road Concord Between David Avenue and Ygnacio Valley HS Driveway	+				31,600	October 2013
67 Oak Grove Road Concord Between David Avenue and Ygnacio Valley HS Driveway	-				18,700	October 2013
	-				32,800	October 2013
L 69 Gilando Stroot Consert Datuson Coluio Stroot and Claster Date	+					October 2013
68 Gilando Street Concord Between Salvio Street and Clayton Road 69 Treat Boulevard Concord Between Bel Air Drive and Winton Drive	+				31,900 32,600	October 2013 October 2013
69 Treat Boulevard Concord Between Bel Air Drive and Winton Drive 70 Mission Boulevard Fremont Between Stanford Avenue and Anza Street	+				15,000	October 2013 October 2013

Arterial ADTs from the past PASS projects (FY 2012-13 to 2014-15)

No. Roadway	Agency	Location	Weekday ADT	Data Collection Date
71 Decoto Road	Union City	Between 7th Street and Alvarado Niles Road	20,000	November 2013
72 Sir San Francis Drake Boulevard	San Anselmo	Between Broadmoor Avenue and Bell Avenue	23,500	November 2013
73 Center Boulevard	San Anselmo	West of Redwood Road	10,700	November 2013
74 Red Hill Avenue	San Anselmo	West of Ancho Vista Avenue	40,700	November 2013
75 Oregon Expressway	Santa Clara County	Between Louis Road and Cowper Road	36,800	November 2013
76 Hacienda Drive	Dublin	Between Haven Place and I-580 WB Ramps	20,900	October 2013
77 Tassajara Road	Dublin	Between Gleason Drive and I-580 WB Ramps	28,000	October 2013
78 Hamilton Avenue	Campbell	Between Central Avenue and Manchester Avenue	41,900	October 2013
79 Meridian Avenue	Campbell	Between Lenn Drive and Blackford Lane	30,000	October 2013
80 Dublin Boulevard	Dublin	Between Golden Gate Drive and Tassajara Road	24,200	September 2012
81 Grand Avenue	Oakland	Between Adeline Street and Perkins Street	15,400	September 2012
82 San Marin Drive	Novato	Between Spinosa Way and Redwood Boulevard	20,200	October 2012
83 Diablo/De Long Avenue	Novato	Between Center Road and U.S. 101	27,700	October 2012
84 Rowland Boulevard	Novato	Between South Novato Boulevard and Vintage Way	21,100	October 2012
85 Ignacio / Bel Marin Keys Boulevard	Novato	Between Alameda Del Prado and Digital Drive	19,200	October 2012
86 Novato Boulevard	Novato	Between Wilson Avenue and Sunset Parkway	17,200	October 2012
87 Redwood Boulevard	Novato	Between Landing Court and Grant Avenue	9,500	October 2012
88 Nave Drive	Novato	Between Rolling Circle and Bel Marin Keys Boulevard	14,200	October 2012
89 Los Gatos Boulevard	Los Gatos	Between Saratoga Road and Garden Lane	22,200	September 2012
90 Third Avenue	Foster City	Between Lakeside Drive and Marsh Drive	7,600	October 2012
91 Foster City Boulevard	Foster City	Between Triton Drive and Balclutha Drive	20,600	October 2012
92 E Hillsdale Boulevard	Foster City	Between Altair Avenue and Edgewater Boulevard	23,600	October 2012
93 Edgewater Boulevard	Foster City	Between Metro Center Boulevard and E Hillsdale Boulevard	17,000	October 2012
94 Metro Center Boulevard	Foster City	Between Shell Boulevard and SR-92 EB Ramps	13,000	October 2012
95 Washington Street	Petaluma	Between Webster Street and Sonoma Mountain Parkway	18,800	October 2012
96 Marsh Road	Menlo Park	Between Middlefield Road and U.S. 101	23,900	October 2012
97 Middlefield Road	Menlo Park	Between Marsh Road and Ringwood Avenue	16,400	October 2012
98 Sand Hill Road	Menlo Park	Between I-280 NB Off-ramp and Addison - Wesley	26,800	October 2012
99 Shoreline Boulevard	Mountain View	Between Church Street and Pear Avenue	23,900	September 2012

Note: If there are more than one ADT count locations on an arterial, the average ADT is reported.

Arterial with ADT ≥ 20,000 vpd	53	54%
Arterial with ADT < 20,000 vpd	46	46%
Total Arterials	99	100%

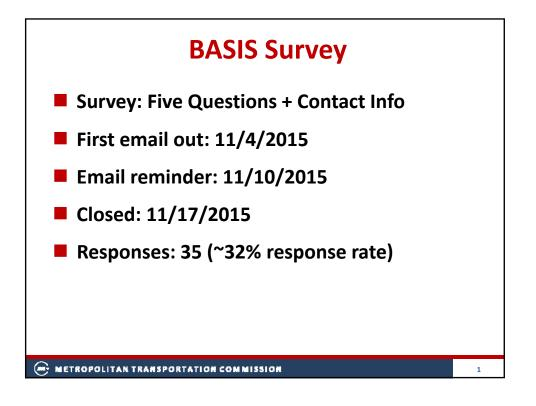
PASS Eligibility Requirements Final

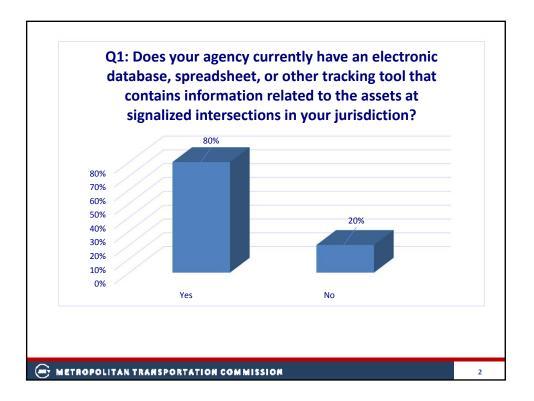
(November 2015)

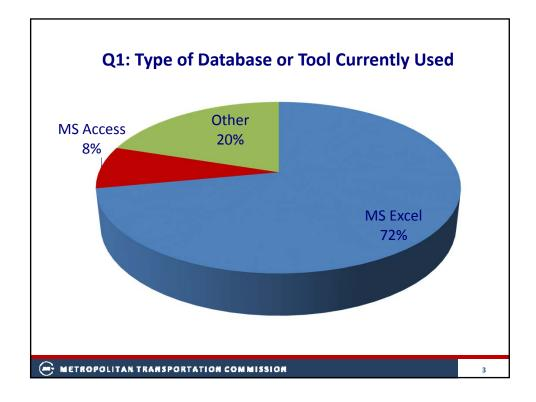
— •	Eligibility Requirements						
Tier	Characteristics	Local Match ¹					
Tier 1	 Tier 1 projects must meet the following three requirements: 1) Arterial functions as a reliever route to nearby freeway(s)²; 2) Arterial serves transit lines with high ridership. Specifically, the total of all lines has at least an average of 1,000 weekday boardings; and 3) Arterial has a minimum Average Daily Traffic (ADT) volume of 20,000 	10% local cash match					
	vehicles, or a minimum peak hour traffic volume of 600 vehicles per hour per lane in the peak direction ³ .						
Tier 2	 Tier 2 projects must meet <u>any two</u> of the following three requirements: 1) Arterial functions as a reliever route to nearby freeway(s)² 2) Arterial serves transit lines with high ridership. Specifically, the total of all lines has at least an average of 1,000 weekday boardings. 	15% local cash match					
	 Arterial has a minimum Average Daily Traffic (ADT) volume of 20,000 vehicles, or a minimum peak hour traffic volume of 600 vehicles per hour per lane in the peak direction³. 						
Tier 3	 Tier 3 projects can meet <u>any</u> of the following three requirements: 1) Arterial functions as a reliever route to nearby freeway(s)²; 2) Arterial serves transit lines with high ridership. Specifically, the total of all lines has at least an average of 1,000 weekday boardings; <u>or</u> 3) Arterial has a minimum Average Daily Traffic (ADT) volume of 20,000 vehicles, or a minimum peak hour traffic volume of 600 vehicles per hour per lane in the peak direction³. 	20% local cash match					
Other cor	ridor characteristics for consideration, but not required for eligibility:						
b) A	rterials with significant changes in traffic patterns and volumes rterials include traffic signals from multiple jurisdictions ignals along an arterial that is impacted by modifications to nearby freeway intercha	anges, implementation of					
d) P F	imp metering, road widening, intersection upgrades, or lane configuration changes roject is in conjunction with other established regional programs, such as Transit Pe reeway Performance Initiative, Ramp Metering, Safe Routes to Schools, Safe Route treets, SMART corridors, Integrated Corridor Management, etc.						
either Cal	e-operated signalized intersections only, a 10% local cash match is required for any trans and/or the local agency. Any financial commitments between Caltrans and the ent must be demonstrated in the project application.	•					

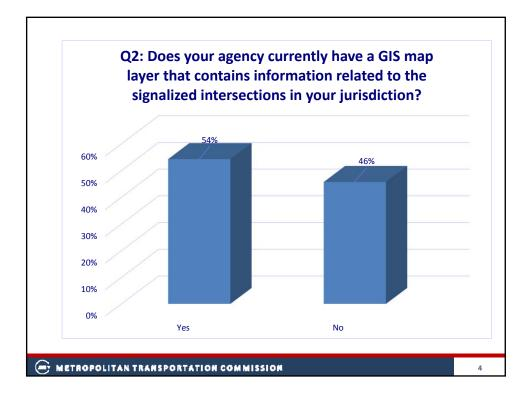
 2 Arterials that function as reliever routes are those that become de-facto diversion routes whenever incidents occur on nearby parallel freeways. Project applicants must provide some type of data to demonstrate the corridor functions in this capacity.

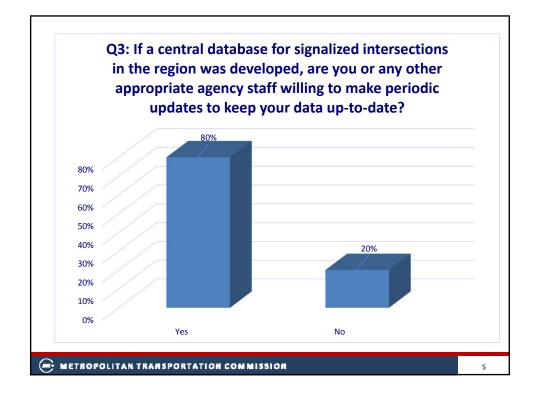
³ Traffic volume data based on the most recent three years.

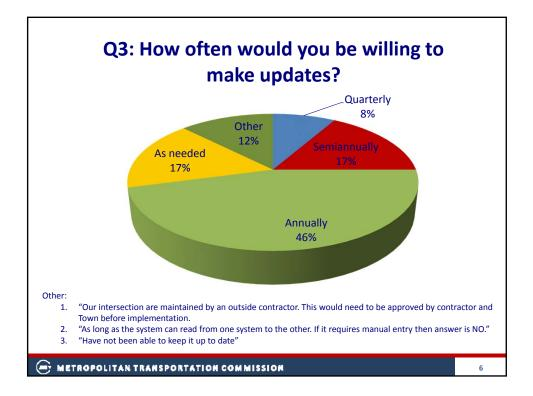


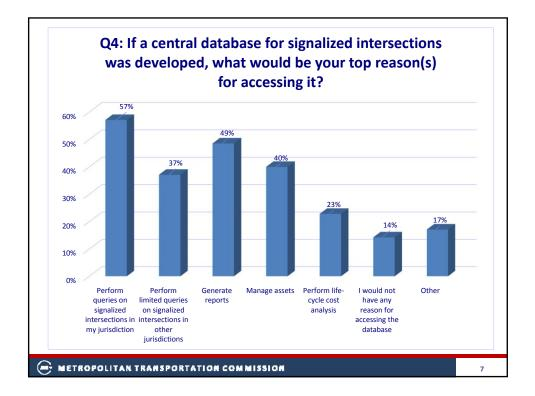




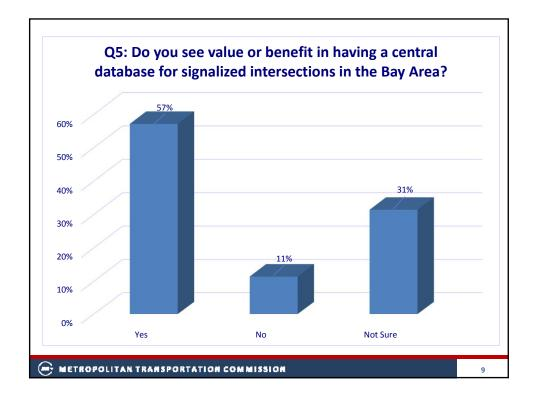








Ma	ike information available to the public.
on wo	ce we currently maintain our own database that has more information than the e currently maintained by the MTC, the only information that would be beneficial uld be accessing data on other jurisdictions . I'm not clear on the use of that data the City at this point but it could prove useful in the future.
	Il assist staff to schedule upgrade/replace of existing components of traffic nals when due and when funding is available.
Im	prove agency coordination on traffic operations.
No	t certain what use it would be.
on Be: dev on	nay help when it comes to cross coordinating with city streets. But can't depend the info in the database if there is no definite mechanism for agency to update. st would be to work with controller manufacturers directly and have them velop an export module where the system automatically updates once a day or ce a week to the central system. This also ensures that future upgrades on ency system will not break this connection.



Alameda County DPW	City of Hayward	City of South S.F.
City of Alameda	City of Menlo Park	City of St Helena
City of Belmont	City of Mountain View	City of Sunnyvale
City of Benicia	City of Novato	City of Union City
City of Brentwood	City of Oakland	County of Marin DPW
City of Brisbane	City of Pacifica	Santa Clara County Roads & Airports Dept.
City of Cupertino	City of Petaluma	Suisun City
City of Daly City	City of Pleasanton	Town of Moraga
City of Dublin	City of Sausalito	Not identified (9)

PFO Funding Opportunity Tracking Matrix						
Funding Opportunity Name	Delevence	Type of Funding	Funding Agency/Lead	Project Type (S/M/E/O)		
Funding Opportunity Name Accelerated Innovation Deployment (AID)	Relevance Med	Federal	FHWA	S/M/E/O		
USDOT - Transportation Investment Generating Economic Recovery (TIGER)	Med	Federal	USDOT	S/M/E/O		
FTA/FHWA - Accessible Transportation Technologies	Med	Federal	USDOT	S/M/O		
Department of Energy	Ivieu	Federal	DOE	E/M		
Transportation Alternatives Program (TAP)		Federal	FHWA			
				S/M/E/O		
Federal Rail Assoc. (FRA)		Federal	FRA FTA	S/M/E/O		
FTA - Expedite		Federal		S/M/E/O		
FTA / NCHRP - Innovations Deserving Exploratory Analysis (IDEA)	Llinh	Federal	FTA	S/M/E/O		
Air Resource Board - Discretionary Funds	High	State	ARB	E/M		
Air Resource Board - Sustainable Freight Action Plan	Med	State	ARB	E/M		
Active Transportation Program (ATP)	Med	State	Caltrans / MTC	M/E/O		
Traffic Light Synchronization Program (TLSP)		State	Caltrans	M		
Surface Transportation Program (STP) funds		State	Caltrans	S/M/E/O		
Alameda Co. Self Help Sales Tax	Med	Local	ACTC	S/M/E/O		
San Mateo Co. Self Help Sales Tax	Med	Local	C/CAG	S/M/E/O		
Contra Costa Co. Self Help Sales Tax	Med	Local	ССТА	S/M/E/O		
Arterial Operations Program	Med	Local	MTC	S/M/E/O		
Santa Clara Co. Self Help Sales Tax	Med	Local	VTA	S/M/E/O		
MTC Climate Change	High	Local	MTC	M/E/O		
BAAQMD / TFCA Grants	High	Local	BAAQMD	M/E/O		
MTC Core Capacity / Cap and Trade Program	High	Local	MTC	M/E/O		
MTC SAFE	High	Local	MTC	S/M/E/O		
BAAQMD / County Program Manager Fund	High	Local	CMA	S/M/E/O		
MTC - One Bay Area Grant (OBAG) 2		Local	MTC	S/M/E/O		
Local Streets and Roads Program		Local	MTC	S/M/E/O		
Napa Co. Self Help Sales Tax		Local	NVTA	S/M/E/O		
Sonoma Co. Self Help Sales Tax		Local	SCTA	S/M/E/O		
SF Co. Self Help Sales Tax		Local	SFCTA	S/M/E/O		
Marin Co. Self Help Sales Tax		Local	TAM	S/M/E/O		
Public Private Partnerships		Private	TBD	S/M/E/O		
Value Capture	-		Local	S/M/E/O		
Public Health Institute		TBD	TBD	S/M/E/O		

Relevance: Near-term funding opprotunities are likely and regional projects have a high chance of meeting funding requirements.

Project Types: Anticipated benefits in the areas of safety (S), mobility (M), environmental (E), or Other (O).

January 5, 2016



METROPOLITANJoseph P. HTRANSPORTATION101 Eighth
Oakland, CCOMMISSIONTEL 510.3TDD/TTYDivision

Joseph P. Bort MetroCenter 101 Eighth Street Oakland, CA 94607-4700 TEL 510.817.5700 TDD/TTY 510.817.5769 FAX 510.817.5848 E-MAIL info@mtc.ca.gov

DATE:

Memorandum

TO: Arterial Operations Committee (AOC)

FR: Linda Lee, MTC

CC: AOP Task Force

RE: AOP Task Force – December 14, 2015 Meeting Summary

The AOP Task Force held a meeting on December 14, 2015. This memo provides a summary of the key discussion items:

- Future of BASIS (Bay Area Signalized Intersection System) -
 - As a follow-up from the November AOP Task Force meeting, feedback was solicited from the CMAs about whether they see usefulness in maintaining a regional traffic signal database. Responses were received from the Napa, Marin, Sonoma, and Contra Costa CMAs. ACTC and SCVTA already stated that the database is important for them and that they will coordinate with their jurisdictions to get it updated annually. In general, while the CMAs see usefulness of the database, they did not express any immediate or definitive need at the moment, and a few offered to check with some of their respective local agencies. Similar to ACTC and VTA, some CMAs indicated their willingness to coordinate with their local agencies to update the data on a regular basis (e.g., annually).
 - There was a discussion about how the Chicago Metropolitan Agency for Planning (CMAP) prepared a report titled, Highway Traffic Signal Inventory, Draft Proposal" (October 29, 2015), which proposes to develop a traffic signal inventory/geodatabase that would contain about 50 attributes. The report identifies a few intended purposes of the database, including influencing regional plan and project development, informing policy decisions, or addressing policy issues.
 - See link below for report: <u>http://www.cmap.illinois.gov/documents/10180/481346/RegionnalSignals_Proposal_20151</u> <u>029_forRTOC.pdf/3aef6a03-a792-44ed-9515-11496c9c25f8</u>
 - As a final recommendation, to make the database useful and the effort to maintain it more manageable, the group discussed reducing the number of attributes (e.g., only those relevant to new technologies related to Connected Vehicles, ITS infrastructure, ICM projects, etc.);

only including primary arterials (major collectors and above) identified in the California Road System (CRS); updating the database only once a year; and having the CMAs coordinate the updates with their respective cities.

- Funding Opportunities Next Steps
 - The group closed out the discussion about the comprehensive list of funding opportunities by going over some of the revisions made based on the feedback from the November Task Force meeting. The group agreed that it would be helpful to make the full spreadsheet, which contains more information, available online. As such, the full spreadsheet is attached to this memo.
 - A Task Force member commented that it can be difficult to find out about the different fund sources, and that local agencies may not have a full time staff person dedicated to writing grant applications. This list could be helpful in identifying funding opportunities that could be pursued as a group. If appropriate, MTC could possibly partner with agencies to submit joint applications.
 - Additional funding sources not already included in the spreadsheet will be solicited from AOC members. The spreadsheet will be updated periodically on an on-going basis.
- Educational Seminars, Workshops, Courses
 - A Task Force member proposed the idea of holding seminars or half-day workshops that would be led by various manufacturers/ vendors to discuss new technologies, such as Connected Vehicles, different types of detection systems, etc. The purpose of these types of seminars would be to help agencies become aware of the different technologies or systems available to them, as they make decisions about future capital investments.
 - There were concerns expressed about ensuring, to the extent possible, that these types of seminars do not become focused opportunities for vendors to promote their products. Otherwise, it could open the floodgates for other vendors to request the same opportunity, or could be perceived as unfairly selecting one vendor over another.
 - The group will continue discussing possible seminar topic ideas at the next Task Force meeting.
 - The group discussed the possibility of MTC hosting one or two traffic signal-related courses offered by the National Highway Institute (NHI) (see attached). The discounted course fee for local agency staff is \$75 per person and \$200 per person for State DOTs. (The regular fee is \$500 per person). The minimum class size is 20 people. MTC would like to first gauge the interest of the AOC.
- The next AOP Task Force meeting is January 13, 2016.

Potential Funding Opportunities for Bay Area Operational Improvement Projects

Prepared for Jan 2016 Arterial Operations Committee Meeting

LINE ID #	Funding Opportunity Name	Type of Funding (Federal/ State/ Local/ Other)	Funding Agency	Eligible Applicant [a]	Project Type (S/M/E/O) [b]	Website
1	Air Resource Board - "Sustainable Freight Action Plan"	State	CARB	MTC / CMA	M/E/O	http://www.arb.ca.gov/gmp/sfti/sfti.htm
2	Alameda County Self Help Sales Tax	County	ACTC	ACTC / Locals	S/M/E/O	http://www.alamedactc.org/
4	Alameda County Vehicle Registration Fees	County	ACTC	ACTC / Locals	S/M/E/O	http://www.alamedactc.org/app_pages/view/8089_
5	BAAQMD / County Program Manager Fund	Regional	BAAQMD	СМА	S/M/E/O	http://www.baaqmd.gov/grant-funding/public-agencies/county-program-manager-fun
6	BAAQMD / Transportation Fund for Clean Air (TFCA) Grant Program	Regional	BAAQMD	Varies	M/E/O	http://www.baaqmd.gov/grant-funding/public-agencies
7	Caltrans Active Transportation Program (ATP)	State	Caltrans / MT	Varies	M/E/O	http://www.dot.ca.gov/hq/LocalPrograms/atp/
8	Caltrans Highway Safety Improvement Program (HSIP)	State	Caltrans	МТС	S	http://dot.ca.gov/hg/LocalPrograms/hsip.html
9	Caltrans State Highway Operation and Protection Program (SHOPP)	State	Caltrans	MTC	S	http://www.dot.ca.gov/hq/transprog/shopp.htm
10	Caltrans Sustainable Transportation Planning Grant Program	State	Caltrans	MTC / CMA	S/M/E/O	http://www.dot.ca.gov/hq/tpp/grants.html
11	Contra Costa County Self Help Sales Tax	County	ССТА	CCTA / Locals	S/M/E/O	http://www.selfhelpcounties.org/focus/counties/ContraCosta.pdf
12	Department of Energy	Federal	DOE	Varies	E/M	http://energy.gov/eere/vehicles/vehicle-technologies-office-financial-opportunities
13	Federal Rail Adminstration (FRA) - Competitive Discretionary Programs	Federal	FRA	Varies	S/M/E/O	https://www.fra.dot.gov/Page/P0021
14	FHWA Accelerated Innovation Deployment (AID)	Federal	FHWA	MTC / CMA	S/M/E/O	http://www.fhwa.dot.gov/innovation/grants/
16	FTA - Expedited Public Transportation Improvement (XPEDITE) Initiative	Federal	FTA	Varies	S/M/E/O	http://www.fta.dot.gov/grants/grants_16556.html
17	FTA / NCHRP - Innovations Deserving Exploratory Analysis (IDEA)	Federal	FTA	Varies	S/M/E/O	http://www.trb.org/IDEAProgram/IDEAProgram.aspx
18	Marin County Self Help Sales Tax	County	ТАМ	TAM / Locals	S/M/E/O	http://www.selfhelpcounties.org/focus/counties/Marin.pdf
19	MTC Arterial Operations Program	Regional	МТС	CMA / Locals	S/M/E/O	http://www.mtc.ca.gov/our-work/operate-coordinate/arterial-operations
20	MTC Cap and Trade Program	Regional	МТС	Varies	M/E/O	http://mtc.ca.gov/our-work/invest-protect/cap-and-trade-funding
21	MTC Climate Change Program	Local	мтс	Varies	M/E/O	http://mtc.ca.gov/our-work/invest-protect/investment-strategies-commitments/protect
23	MTC One Bay Area Grant (OBAG) Program	Regional	мтс	Varies	S/M/E/O	http://www.mtc.ca.gov/funding/obag2/
24	MTC State Transit Assistance (STA)	Regional	мтс	Varies	S/M/E/O	http://mtc.ca.gov/our-work/invest-protect/investment-strategies-commitments/transi
25	MTC Transportation Development Act (TDA)	Regional	мтс	Varies	S/M/E/O	http://mtc.ca.gov/our-work/invest-protect/investment-strategies-commitments/transi
26	Napa County Self Help Sales Tax	County	NVTA	NVTA / Locals	S/M/E/O	http://www.selfhelpcounties.org/focus/counties/Napa.pdf
28	Public Private Partnerships	Private	Varies	Varies	S/M/E/O	http://www.ncppp.org/
29	San Francisco County Self Help Sales Tax	County	SFCTA	SFCTA / SFMTA	S/M/E/O	http://www.selfhelpcounties.org/focus/counties/SanFrancisco.pdf
30	San Mateo County Self Help Sales Tax	County	C/CAG	C/CAG / Locals	S/M/E/O	http://ccag.ca.gov/funding/measure-m/
31	Santa Clara County Self Help Sales Tax	County	VTA	VTA / Locals	S/M/E/O	http://www.selfhelpcounties.org/focus/counties/SantaClara.pdf
32	Sonoma County Self Help Sales Tax	County	SCTA	SCTA / Locals	S/M/E/O	http://www.selfhelpcounties.org/focus/counties/Sonoma.pdf
34	USDOT - Accessible Transportation Technologies Research Initiative (ATTRI)	Federal	USDOT	Varies	S/M/O	http://www.its.dot.gov/attri/
35	USDOT - Connected Vehicle Pilot Deployment (Wave 2)	Federal	USDOT	Varies	S/M/E/O	http://www.its.dot.gov/pilots/
36	USDOT - Smart Cities Challenge	Federal	USDOT	Locals	S/M/E/O	https://www.transportation.gov/smartcity
37	USDOT - Transportation Investment Generating Economic Recovery (TIGER)	Federal	USDOT	MTC / CMA	S/M/E/O	http://www.transportation.gov/tiger
38	Value Capture	Varies	CMA / Local	Varies	S/M/E/O	https://www.fhwa.dot.gov/ipd/revenue/non_pricing/sources_tools/value_capture_rev
39	Various Other Grant Opportunities	Varies	Varies	Varies	Varies	http://www.grants.gov/

Notes:

[a] Eligible Applicant indicates who can apply for the funds.

[b] Project Types: Anticipated benefits in the areas of: Safety (S), Mobility (M), Environmental (E), or Other (O).

Ind
ect-our-climate/climate-initiatives
sit-21st-century/transit-operating-0
sit-21st-century/transit-operating-0
evenue.aspx

Course Number FHWA-NHI-133124

COURSE TITLE

Performance Management of Traffic Signal Systems

Note: This course will offer special pricing to the following groups: Local Agencies - \$\\$75.00 per person; State DOT's - \$200.00 per person. The reduced prices are being provided by the FHWA Office of Operations.

Performance Management of Traffic Signal Systems is a two-day course that provides a systematic approach for selecting, developing and reporting meaningful performance measures that are integral to an objectives and performance based approach to traffic signal system management, operation and maintenance. This course explores stakeholder expectations to support development of linkages between measures of effectiveness and agency objectives. Current methods for data collection, data management, development and reporting of performance measures will be discussed and explored through interactive exercises.

Many agencies perform project-level performance assessments intended to quantify: 1) the degree to which an operational problem might exist, and/or 2) the user benefits associated with deploying a new traffic signal timing plan or implementing a new treatment at an intersection or in a corridor. Generally, these assessments consist of analytical studies and/or field studies. While important, these assessments are often limited in scope and provide only cursory insight into the overall effectiveness of traffic signal program activities in the context of agency mission, goals, and objectives.

The goal of this course is to assist agencies in the development and implementation of a process for measuring and communicating the performance and effectiveness of traffic signal systems, both at the project and program level.

OUTCOMES

Upon completion of the course, participants will be able to:

- Engage stakeholders
- Document stakeholder objectives and resources
- Select measures of effectiveness (MOEs)
- Develop a strategy for performance measurements
- Incorporate performance measure into day-to-day operations
- Track performance
- Report outcomes

TARGET AUDIENCE

Professionals involved in the design, management, operation or maintenance of traffic signal systems. This includes design engineers, operations engineers and technicians (advanced) of state/local agencies, consultants, and FHWA Operations staff.

TRAINING LEVEL: Basic

FEE: 2015: \$500 Per Person; 2016: \$500 Per Person

LENGTH: 2 DAYS (CEU: 1.2 UNITS)

CLASS SIZE: MINIMUM: 20; MAXIMUM: 30

NHI Customer Service: (877) 558-6873 • nhicustomerservice@dot.gov

Course Number FHWA-NHI-133125

COURSE TITLE

Successful Traffic Signal Management: The Basic Service Approach

Note: This course will offer special pricing to the following groups: Local Agencies - \$75.00 per person; State DOT's - \$200.00 per person. The reduced prices are being provided by the FHWA Office of Operations.

Successful Traffic Signal Management: The Basic Service Approach is a two-day course aimed at helping agencies ensure that their limited resources are directed towards meeting the needs of the agencies most important stakeholders. A Traffic Signal Management Plan (TSMP) is a tool that documents and aligns an agencies traffic signal design, operation and maintenance strategies to achieve basic service objectives. The application of systematic business processes is integral to maintaining the resources and workforce capability that is necessary to sustain the operation and maintenance of traffic signal systems over long periods of time. Agencies that clearly articulate their operational objectives and meaningfully measure performance tend to operate and maintain traffic signal systems more effectively than agencies that fail to document this information.

The purpose of this course will be to describe and expand on the Basic Service Concept for use in developing an agency's Traffic Signal Management Plan. Emphasis will be placed on an agency developing a simply stated goal and then developing objectives, strategies and tactics enabling them to accomplish their stated goal. Each element of the traffic signal management plan will be thoroughly covered, resulting in a guideline that agencies can follow to develop their own TSMP.

OUTCOMES

Upon completion of the course, participants will be able to:

- Formulate clear objectives
- Select appropriate standards of performance
- Identify performance measures
- Relate organizational capabilities and resource allocation to objectives
- Assess infrastructure reliability
- Identify signal timing strategies
- Document communication policies
- Apply effective design strategies
- Develop a traffic signal management plan

TARGET AUDIENCE

Professionals involved in the design, management, operation or maintenance of traffic signal systems. This includes design engineers, operations engineers and technicians (advanced) of state/local agencies, consultants, and FHWA Operations staff.

TRAINING LEVEL: Basic

FEE: 2015: \$500 Per Person; 2016: \$500 Per Person

LENGTH: 2 DAYS (CEU: 1.2 UNITS)

CLASS SIZE: MINIMUM: 20; MAXIMUM: 30

NHI Customer Service: (877) 558-6873 • nhicustomerservice@dot.gov